

Centuria Industrial REIT | ASX:CIP HY23 Property Compendium

Centuria

Contents

New South Wales portfolio

6 Macdonald Road, Ingleburn	10
10 Williamson Road, Ingleburn	11
12 Williamson Road, Ingleburn	12
144 Hartley Road, Smeaton Grange	13
82 Rodeo Drive, Gregory Hills	14
56-88 Lisbon Street, Fairfield	15
37–51 Scrivener Street, Warwick Farm	16
457 Waterloo Road, Chullora	17
92-98 Cosgrove Road, Enfield	18
67-69 Mandoon Road, Girraween	19
74–94 Newton Road, Wetherill Park	20
160 Newton Road, Wetherill Park	21
164 Newton Road, Wetherill Park	22
8 Hexham Place, Wetherill Park	23
52–74 Quarry Road, Erskine Park	24
8 Penelope Crescent, Arndell Park	25
29 Penelope Crescent, Arndell Park	26
29 Glendenning Road, Glendenning	27
75 Owen Street, Glendenning	28
8 Lexington Drive, Bella Vista	29
2 Woolworths Way, Warnervale	30

Victoria portfolio

33
34
35
36
37
38
39
40
41
3 3

51-65 Wharf Road, Port Melbourne	42
43-49 Wharf Road, Port Melbourne	43
370 Lorimer Street, Port Melbourne	44
140 Fulton Drive, Derrimut	45
45 Fulton Drive, Derrimut	46
346 Boundary Road, Derrimut	47
35 Fulton Drive, Derrimut	48
95 Fulton Drive, Derrimut	49
30 Fulton Drive, Derrimut	50
513 Mt Derrimut Road, Derrimut	51
179 Studley Court, Derrimut	52
159-169 Studley Court, Derrimut	53
119 Studley Court, Derrimut	54
69 Studley Court, Derrimut	55
International Drive, Westmeadows	56
51–73 Lambeck Drive, Tullamarine	57
9 Fellowes Court, Tullamarine	58
110 Northcorp Boulevard, Broadmeadows	59
24–32 Stanley Drive, Somerton	60
49 Temple Drive, Thomastown	61
2 Keon Parade, Keon Park	62
40 Scanlon Drive, Epping	63
90-118 Bolinda Road, Campbellfield	64
75–95 & 105 Corio Quay Road, North Geelong	65

Queensland portfolio

22 Hawkins Crescent, Bundamba	67
1 Ashburn Road, Bundamba	68
42 Hoepner Road, Bundamba	69
33–37 & 43–45 Mica Street, Carole Park	70
616 Boundary Road, Richlands	71
680 Boundary Road, Richlands	72
24 West Link Place, Richlands	73
149 Kerry Street, Archerfield	74

55 Musgrave Road, Cooper Plains	75
5/243 Bradman Street, Acacia Ridge	76
60–80 Southlink Street, Parkinson	77
Lahrs Road, Ormeau	78
35 Cambridge Street, Coorparoo	79
69 Rivergate Place, Murarrie	80
46 Gosport Street, Hemmant	81
16 Robinson Road, East Virginia	82
51 Depot Street, Banyo	83
31 Gravel Pit Road, Darra	84
21 Jay Street, Townsville	85

Australian Capital Territory portfolio

54 Sawmill Circuit, I	Hume	87

Western Australia portfolio

310 Spearwood Avenue, Bibra Lake	89
Lot 14 Sudlow Road, Bibra Lake	90
23 Selkis Road, Bibra Lake	91
16–18 Baile Road, Canning Vale	92
204-208 Bannister Road, Canning Vale	93
92 Robinson Avenue, Belmont	94
103 Stirling Crescent & 155 Lakes Road, Hazelmere	95
48-54 Kewdale Road, Welshpool	96

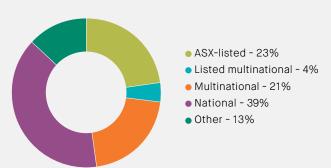
South Australia portfolio

23-41 Galway Avenue, Marleston	98
27-30 Sharp Court, Cavan	99
32–54 Kaurna Avenue, Edinburgh	100
9–13 Caribou Drive, Direk	101
15-19 Caribou Drive, Direk	102

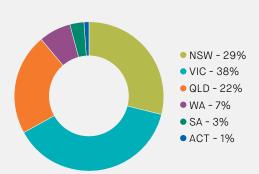


Overview

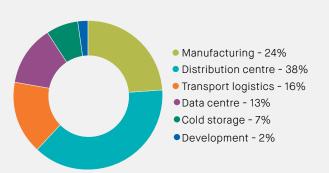
Tenant composition (by income)



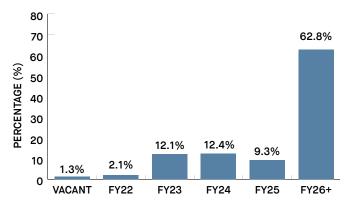
Geographic diversification



Industrial sub-sector diversification



Weighted average lease expiry (by income)



Key portfolio metrics

	HY23	FY22
#	88	88
\$m	3,865	4,101
%	4.66	4.19
sqm	1,290,796	1,330,182
sqm	15,185	15,156
%	98.7	98.8
yrs	8.1	8.3
%	98.5	98.5
%	83	85
#	173	167
	\$m % sqm sqm % yrs %	# 88 \$m 3,865 % 4.66 sqm 1,290,796 sqm 15,185 % 98.7 yrs 8.1 % 98.5 % 83

Top 10 tenants (by gross income)

RANK	TENANT	% TOTAL INCOME
1	Telstra	9%
2	Arnott's	8%
3	Woolworths	4%
4	AWH	4%
5	Visy	4%
6	Scott's Refrigerated Logistics	3%
7	Fantastic Furniture	2%
8	Green's General Foods	2%
9	API	2%
10	Bidfood Australia	2%

Portfolio overview

ASSET	STATE	OWNERSHIP	VALUE (\$M)	CAP RATE	GLA(SQM)	WALE (YEARS) ¹	OCCUPANCY ¹	CLASSIFICATION
56-88 Lisbon Street, Fairfield East	NSW	100%	200.5	4.13%	60,224	2.8	100.0%	Distribution Centre
2 Woolworths Way, Warnervale	NSW	100%	120.0	5.25%	54,196	8.6	100.0%	Distribution Centre
67-69 Mandoon Road, Girraween	NSW	100%	84.0	4.75%	25,418	4.9	100.0%	Cold Storage
12 Williamson Road, Ingleburn	NSW	100%	75.0	4.25%	25,666	13.8	100.0%	Manufacturing
92-98 Cosgrove Road, Enfield	NSW	100%	73.4	4.50%	20,051	3.9	100.0%	Transport Logistics
82 Rodeo Road, Gregory Hills	NSW	100%	71.0	4.13%	22,481	8.0	100.0%	Transport Logistics
37-51 Scrivener Street, Warwick Farm	NSW	100%	70.0	4.50%	28,629	9.5	100.0%	Manufacturing
10 Williamson Road, Ingleburn	NSW	100%	67.0	4.75%	27,260	0.6	100.0%	Manufacturing
457 Waterloo Road, Chullora	NSW	100%	47.8	4.50%	16,051	4.3	100.0%	Transport Logistics
160 Newton Road, Wetherill Park	NSW	100%	41.0	4.50%	13,233	5.8	100.0%	Distribution Centre
74-94 Newton Road, Wetherill Park	NSW	100%	39.0	5.25%	16,962	3.6	100.0%	Distribution Centre
164 Newton Road, Wetherill Park	NSW	100%	39.0	4.50%	11,883	2.0	100.0%	Distribution Centre
29 Glendenning Road, Glendenning	NSW	51%	35.4	4.25%	11,516	5.9	100.0%	Manufacturing
6 Macdonald Road, Ingleburn	NSW	100%	33.5	4.50%	12,370	1.8	100.0%	Transport Logistics
8 Penelope Crescent, Arndell Park	NSW	100%	32.0	4.50%	11,420	4.7	100.0%	Distribution Centre
29 Penelope Crescent, Arndell Park	NSW	100%	30.0	4.50%	9,419	0.9	100.0%	Distribution Centre
144 Hartley Road, Smeaton Grange	NSW	100%	25.4	4.50%	8,710	7.3	100.0%	Distribution Centre
8 Lexington Drive, Bella Vista	NSW	51%	18.2	4.25%	4,458	9.3	100.0%	Distribution Centre
75 Owen Street, Glendenning	NSW	100%	17.1	4.25%	4,670	3.3	100.0%	Distribution Centre
52-74 Quarry Road, Erskine Park	NSW	51%	14.4	4.25%	4,131	3.9	100.0%	Distribution Centre
8 Hexham Place, Wetherill Park	NSW	100%	12.2	4.25%	3,217	0.9	100.0%	Distribution Centre
Telstra Data centre, Clayton	VIC	100%	500.0	4.00%	26,934	27.7	100.0%	Data Centre
207-219 Browns Road, Noble Park	VIC	100%	65.0	5.00%	43,321	4.0	100.0%	Distribution Centre
45 Fulton Drive, Derrimut	VIC	100%	62.5	4.50%	10,848	3.7	100.0%	Cold Storage
324-332 Frankston-Dandenong Road, Dandenong South	VIC	100%	58.5	4.50%	28,631	4.5	100.0%	Distribution Centre
1 International Drive, Westmeadows	VIC	100%	57.0	5.50%	25,800	2.7	94.1%	Transport Logistics
102–128 Bridge Road, Keysborough	VIC	100%	52.8	5.25%	24,740	1.6	98.4%	Transport Logistics
95-105 South Gippsland Highway, Dandenong South	VIC	50%	50.6	4.13%	20,265	4.1	100.0%	Distribution Centre
24-32 Stanley Drive, Somerton	VIC	100%	44.3	5.00%	24,350	0.8	100.0%	Manufacturing
110 Northcorp Boulevard, Broadmeadows	VIC	100%	42.0	4.25%	15,375	9.9	100.0%	Manufacturing
2 Keon Parade, Keon Park	VIC	100%	38.7	4.50%	19,251	8.6	100.0%	Manufacturing
14-17 Dansu Court, Hallam	VIC	100%	37.5	4.50%	17,070	6.8	100.0%	Transport Logistics
500 Princes Highway, Noble Park	VIC	100%	36.5	5.25%	14,133	3.5	100.0%	Transport Logistics

^{1.} By gross income.

Portfolio overview

ASSET	STATE	OWNERSHIP	VALUE (\$M)	CAP RATE	GLA(SQM)	WALE (YEARS) ¹	OCCUPANCY ¹	CLASSIFICATION
75-95 & 105 Corior Quay Road, North Geelong	VIC	100%	36.0	5.50%	21,302	8.6	100.0%	Distribution Centre
590 Heatherton Road, Clayton South	VIC	100%	27.5	4.50%	9,575	9.0	100.0%	Distribution Centre
513 Mt Derrimut Rd, Derrimut	VIC	100%	27.0	4.50%	12,695	3.3	100.0%	Transport Logistics
12-13 Dansu Court, Hallam	VIC	100%	26.5	4.50%	11,526	5.8	100.0%	Distribution Centre
140 Fulton Drive, Derrimut	VIC	100%	25.7	4.50%	11,405	5.7	100.0%	Distribution Centre
49 Temple Drive, Thomastown	VIC	100%	23.1	4.75%	12,668	3.9	100.0%	Manufacturing
51-65 Wharf Road, Port Melbourne	VIC	100%	22.0	4.25%	3,720	0.5	100.0%	Distribution Centre
30 Fulton Drive, Derrimut	VIC	100%	20.8	5.00%	10,733	1.0	100.0%	Distribution Centre
179 Studley Court, Derrimut	VIC	100%	20.5	4.75%	10,106	2.4	100.0%	Distribution Centre
51-73 Lambeck Drive, Tullamarine	VIC	100%	18.8	5.00%	9,299	3.3	100.0%	Transport Logistics
159-169 Studley Court, Derrimut	VIC	100%	18.5	4.75%	7,725	4.0	100.0%	Distribution Centre
69 Studley Court, Derrimut	VIC	50%	18.3	4.50%	7,183	2.0	100.0%	Transport Logistics
870 Lorimer Street, Port Melbourne	VIC	100%	18.0	4.25%	2,392	1.3	100.0%	Distribution Centre
119 Studley Court, Derrimut	VIC	100%	12.4	4.50%	5,497	0.3	100.0%	Distribution Centre
95 Fulton Drive, Derrimut	VIC	100%	12.0	4.50%	5,331	1.0	100.0%	Distribution Centre
346 Boundary Road, Derrimut	VIC	100%	11.9	5.50%	3,888	1.7	100.0%	Transport Logistics
43-49 Wharf Road, Port Melbourne	VIC	100%	11.5	4.25%	2,378	0.6	100.0%	Distribution Centre
40 Scanlon Drive, Epping	VIC	50%	8.8	5.25%	4,685	3.1	100.0%	Distribution Centre
85 Fulton Drive, Derrimut	VIC	100%	7.4	4.75%	3,419	4.6	100.0%	Distribution Centre
9 Fellowes Court, Tullamarine	VIC	100%	7.0	5.00%	4,072	3.0	100.0%	Transport Logistics
31-35 Hallam Road, Hallam	VIC	100%	6.2	6.00%	4,810	3.7	100.0%	Transport Logistics
46 Robinson Road East, Virginia	QLD	100%	290.0	4.25%	44,785	27.0	100.0%	Manufacturing
60-80 Southlink Road, Parkinson	QLD	100%	59.7	4.50%	8,430	3.9	100.0%	Cold Storage
1 Lahrs Road, Ormeau	QLD	100%	55.0	4.50%	9,544	4.2	100.0%	Cold Storage
22 Hawkins Crescent, Bundamba	QLD	100%	53.5	5.00%	18,956	1.9	100.0%	Distribution Centre
33-37 & 43-45 Mica Street, Carole Park	QLD	100%	41.6	5.25%	18,213	6.7	100.0%	Manufacturing
149 Kerry Road, Archerfield	QLD	100%	38.8	5.00%	13,774	2.1	100.0%	Manufacturing
21 Jay Street, Townsville	QLD	100%	35.0	5.75%	10,291	9.4	100.0%	Distribution Centre
69 Rivergate Place, Murarrie	QLD	100%	34.0	5.25%	11,353	0.4	100.0%	Distribution Centre
46 Gosport Street, Hemmant	QLD	100%	32.2	5.25%	12,578	2.7	100.0%	Manufacturing
680 Boundary Road, Richlands	QLD	100%	31.0	5.25%	12,732	2.3	100.0%	Distribution Centre
1 Ashburn Road, Bundamba	QLD	50%	26.7	5.00%	13,314	2.1	100.0%	Distribution Centre
5/243 Bradman Street, Acacia Ridge	QLD	100%	26.6	4.50%	9,901	6.8	100.0%	Distribution Centre
616 Boundary Road, Richlands	QLD	100%	22.9	5.75%	12,549	_	0.0%	Transport Logistics

^{1.} By gross income.

Portfolio overview

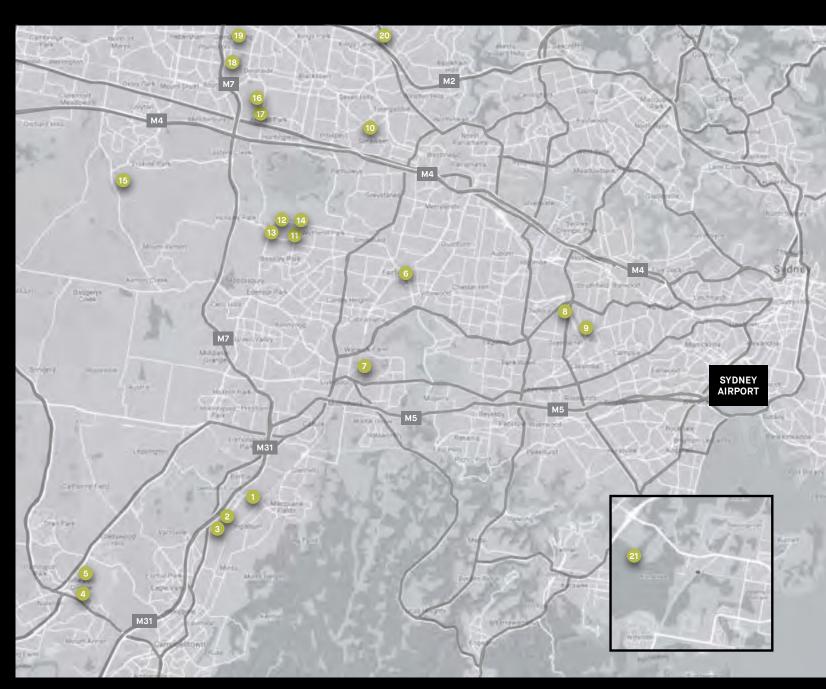
ASSET	STATE	OWNERSHIP	VALUE (\$M)	CAP RATE	GLA(SQM)	WALE (YEARS)1	OCCUPANCY ¹	CLASSIFICATION
55 Musgrave Road, Cooper Plains	QLD	100%	22.3	5.50%	10,962	2.6	100.0%	Transport Logistics
51 Depot Street, Banyo	QLD	100%	21.8	4.50%	4,099	11.0	100.0%	Cold Storage
31 Gravel Pit Road, Darra	QLD	100%	19.1	5.00%	9,089	4.4	100.0%	Distribution Centre
35 Cambridge Street, Coorparoo	QLD	100%	15.5	5.25%	5,902	5.5	100.0%	Manufacturing
42 Hoepner Road, Bundamba	QLD	50%	11.2	5.00%	5,001	4.3	100.0%	Distribution Centre
24 West Link Place, Richlands	QLD	100%	10.8	5.25%	5,061	2.5	100.0%	Transport Logistics
310 Spearwood Avenue, Bibra Lake	WA	100%	76.5	6.00%	59,565	3.2	100.0%	Distribution Centre
Lot 14 Sudlow Road, Bibra Lake	WA	100%	45.2	6.00%	39,485	2.6	100.0%	Distribution Centre
48-54 Kewdale Road, Welshpool	WA	100%	37.8	6.00%	20,399	1.6	77.7%	Distribution Centre
103 Stirling Cres & 155 Lakes Rd, Hazelmere	WA	100%	32.2	5.66%	9,970	4.7	100.0%	Manufacturing
23 Selkis Road, Bibra Lake	WA	100%	31.1	5.25%	19,173	9.5	100.0%	Manufacturing
16-18 Baile Road, Canning Vale	WA	100%	22.3	5.50%	11,048	0.7	100.0%	Transport Logistics
92 Robinson Avenue, Belmont	WA	100%	13.8	6.00%	7,019	1.5	100.0%	Transport Logistics
23-41 Galway Avenue, Marleston	SA	100%	40.5	4.88%	23,695	9.0	100.0%	Manufacturing
32-54 Kaurna Avenue, Edinburgh Park	SA	100%	25.0	5.00%	12,870	9.0	100.0%	Manufacturing
27-30 Sharp Court, Cavan	SA	100%	23.3	4.25%	8,232	4.8	100.0%	Distribution Centre
9-13 Caribou Drive, Direk	SA	100%	12.7	5.50%	7,027	2.0	100.0%	Distribution Centre
54 Sawmill Circuit, Hume	ACT	100%	24.2	5.00%	8,689	4.5	100.0%	Transport Logistics
Total Stabilised			3,803.0	4.66%	1,290,796	8.1	98.7%	
90-118 Bolinda Road, Campbellfield	VIC	100%	44.0					Development
204-208 Bannister Road, Canning Vale	WA	100%	15.9					Development
15-19 Caribou Drive, Direk	SA	100%	2.3					Development
Total Portfolio			3,865.2	4.66%	1,290,796	8.1	98.7%	

^{1.} By gross income.



New South Wales portfolio

- 1 6 Macdonald Road, Ingleburn
- 2 10 Williamson Road, Ingleburn
- 3 12 Williamson Road, Ingleburn
- 4 144 Hartley Road, Smeaton Grange
- 5 82 Rodeo Drive, Gregory Hills
- 6 56-88 Lisbon Street, Fairfield
- 7 37-51 Scrivener Street, Warwick Farm
- 8 457 Waterloo Road, Chullora
- 9 92-98 Cosgrove Road, Enfield
- 10 67-69 Mandoon Road, Girraween
- 11 74–79 Newton Road, Wetherill Park
- 12 160 Newton Road, Wetherill Park
- 13 164 Newton Road, Wetherill Park
- 14 8 Hexham Place, Wetherill Park
- 15 52-74 Quarry Road, Erskine Park
- 16 8 Penelope Crescent, Arndell Park
- 17 29 Penelope Crescent, Arndell Park
- 18 29 Glendenning Road, Glendenning
- 19 75 Owen Street, Glendenning
- 20 8 Lexington Drive, Bella Vista
- 21 2 Woolworths Way, Warnervale



6 Macdonald Road, Ingleburn

Location

Ingleburn is located approximately 35km south west of the Sydney CBD and has direct access to the M5 and M7 motorways.

Description

The property was completed in 2010 and comprises a modern warehouse with associated office space, designed to accommodate two tenancies with basement car parking. The facility includes a container rated hardstand and a truck turning area.

ASSET SOMMART		
Current book value		\$33.5m
Capitalisation rate		4.50%
GLA (sqm)		12,370
Site area (ha)		2.3
WALE (years)		1.8
Occupancy		100%
Industrial sub-sector		Transport Logisitics
Site cover		54%
Zoning		IN1 - General Industrial
Year constructed/major refurbishment		2010
TENANCY SUMMARY	EXPIRY	AREA (SQM)
Sekisui House	FY25	7,188
Australia Post	FY24	5,182
VALUATION SUMMARY		
Book value		\$33.5m
Most recent external valuation		\$33.5m
Valuation date		December 2021
Valuer		Savills
Capitalisation rate (last external valuation)		4.00%



10 Williamson Road, Ingleburn

Location

Ingleburn is located approximately 35km south west of the Sydney CBD and has direct access to the M5 and M7 motorways.

Description

The property comprises of a new and recently upgraded warehouse distribution centre and associated offices. The property is divided into three separate tenancies and adjoins the CIP property at 12 Williamson Road. The site's rear warehouse contains four gantry trains and cross docking facilities. The site benefits from a large driveway and rear hardstand.

ACCET COMMAN		
Current book value		\$67.0m
Capitalisation rate		4.75%
GLA (sqm)		27,260
Site area (ha)		5.2
WALE (years)		0.6
Occupancy		100%
Industrial sub-sector		Manufacturing
Site cover		52%
Zoning		IN1 - General Industrial
Year constructed/major refurbishment		2007
TENANCY SUMMARY	EXPIRY	AREA (SQM)
Visy	FY24	27,260
VALUATION SUMMARY		
Book value		\$67.0m
Most recent external valuation		\$67.0m
Valuation date		December 2022
Valuer		Knight Frank
Capitalisation rate (last external valuation)		4.75%



12 Williamson Road, Ingleburn

Location

Ingleburn is located approximately 35km south west of the Sydney CBD and has direct access to the M5 and M7 motorways. 12 Williamson Road adjoins the CIP asset at 10 Williamson Road.

Description

The property comprises a substantial distribution warehouse, processing facility, and associated offices with internal clearances of around 10 metres.

	\$75.0m
	4.25%
	25,666
	4.4
	13.8
	100%
	Manufacturing
	58%
	IN1 - General Industrial
	~1970
EXPIRY	AREA (SQM)
FY37	25,666
	\$75.0m
	\$74.5m
	December 2021
	Savills
	3.50%



144 Hartley Road, Smeaton Grange

Location

An established industrial market in southwest Sydney, providing good connectivity to the Hume Highway, M5 and M7 Motorways as well as benefitting from the future Moorebank Intermodal Terminal and Western Sydney Airport developments.

Description

The 1.6ha site comprises a high-quality warehouse and office space. The internal warehouse clearance is between 9.5m and 11.1m complemented by three on-grade roller doors and two loading docks. The property was recently refurbished with an expanded hardstand, new skylights, LED lighting and a refreshed office.

ASSET SUMMARY		
Current book value		\$25.4m
Capitalisation rate		4.50%
GLA (sqm)		8,710
Site area (ha)		1.6
WALE (years)		7.3
Occupancy		100%
Industrial sub-sector		Distribution Centre
Site cover		54%
Zoning		IN1 - General Industrial
Year constructed/major refurbishment		2006
TENANCY SUMMARY	EXPIRY	AREA (SQM)
Easy Signs	FY30	8,710
VALUATION SUMMARY		
Book value		\$25.4m
Most recent external valuation		\$25.4m
Valuation date		June 2022
Valuer		JLL
Capitalisation rate (last external valuation)		4.00%



82 Rodeo Drive, Gregory Hills

Location

The asset is located in Gregory Hills, within Sydney's south-west, the fastest growing corridor for population in the Sydney metropolitan area, and provides excellent connectivity to the M5 and Camden Valley Way motorways.

Description

The property comprises 742sqm of office and 21,697sqm of 'crossdock' warehousing, meaning it has loading on opposite sides for receiving and dispatching. The property features drive around access, and ESFR sprinkler system and multiple awnings for all weather loading.

Current book value		\$71.0m
Capitalisation rate		4.13%
GLA (sqm)		22,481
Site area (ha)		4.3
WALE (years)		8.0
Occupancy		100%
Industrial sub-sector		Transport Logistics
Site cover		52%
Zoning		IN1 - General Industrial
Year constructed/major refurbishment		2015/2017
TENANCY SUMMARY	EXPIRY	AREA (SQM)
GMK Logistics	FY31	22,481
VALUATION SUMMARY		
Book value		\$71.0m
Most recent external valuation		\$71.0m
Valuation date		December 2022
Valuer		Savills
Capitalisation rate (last external valuation)		4.13%



56-88 Lisbon Street, Fairfield

Location

The property is one of the largest and highest quality Super Prime industrial facilities within Sydney's infill markets. The 8.4ha site has three street frontages, provides excellent exposure and is located in close proximity to major arterial roads (Woodville Road and the Hume Highway), the Yennora Intermodal Terminal (2km) and the Parramatta CBD (6km).

Description

The property is one of the largest and highest quality Super Prime industrial facilities within infill markets of Sydney. The asset features minimum clearance of 11.6m, internal and external LED lighting and ESFR sprinklers throughout. The property is accessed via 57 loading docks and the layout of the assets provides potential to be further subdivided, providing up to four tenancies.

Current book value		\$200.5m
Capitalisation rate		4.13%
GLA (sqm)		60,224
Site area (ha)		8.3
WALE (years)		2.8
Occupancy		100%
Industrial sub-sector		Distribution Centre
Site cover		73%
Zoning		IN1 - General Industrial
Year constructed/major refurbishment		2005
TENANCY SUMMARY	EXPIRY	AREA (SQM)
Fantastic Furniture	FY27	36,635
DB Schenker	FY24	23,588
VALUATION SUMMARY		
Book value		\$200.5m
Most recent external valuation		\$200.5m
Valuation date		December 2022
Valuer		Savills
Capitalisation rate (last external valuation)		4.13%



37-51 Scrivener Street, Warwick Farm

Location

Located at Warwick Farm, 31km south west of the Sydney CBD. Warwick Farm is an established industrial precinct located on the northern side of the Hume Highway.

Description

The property comprises a mixture of traditional industrial buildings and modern high clearance warehouses, which have been amalgamated over time.

ASSET SUMMARY		
Current book value		\$70.0m
Capitalisation rate		4.50%
GLA (sqm)		28,629
Site area (ha)		4.1
WALE (years)		9.5
Occupancy		100%
Industrial sub-sector		Manufacturing
Site cover		70%
Zoning		IN1 - General Industrial
Year constructed/major refurbishment		~1970
TENANCY SUMMARY	EXPIRY	AREA (SQM)
Visy	FY32	28,629
VALUATION SUMMARY		
Book value		\$70.0m
Most recent external valuation		\$70.0m
Valuation date		December 2022
Valuer		CBRE
Capitalisation rate (last external valuation)		4.50%



457 Waterloo Road, Chullora

Location

Situated in Chullora, an established industrial precinct, 15km south west of the Sydney CBD and 3km north west of the Enfield Intermodal Logistics Centre. Waterloo Road connects to the Hume Highway, linking the property to Sydney's greater ring-road via close proximity to the M5 and M4 Motorways.

Description

The property comprises freestanding office and warehouse facilities, which were extensively refurbished in 2013. The warehouse benefits from a mix of on-grade and raised dock access, further enhanced via 18 roller doors.

ASSET SUMMARY		
Current book value		\$47.8m
Capitalisation rate		4.50%
GLA (sqm)		16,051
Site area (ha)		2.6
WALE (years)		4.3
Occupancy		100%
Industrial sub-sector		Transport Logistics
Site cover		62%
Zoning		IN2 - Light Industrial
Year constructed/major refurbishment		~1980
TENANCY SUMMARY	EXPIRY	AREA (SQM)
EWE Global Express	FY27	16,051
VALUATION SUMMARY		
Book value		\$47.8m
Most recent external valuation		\$47.8m
Valuation date		December 2022
Valuer		Colliers
Capitalisation rate (last external valuation)		4.50%



92-98 Cosgrove Road, Enfield

Location

Enfield is an established industrial and logistics area, c.16km west of the Sydney CBD. The property is adjacent to the Enfield Intermodal Logistics Centre, which is linked to Port Botany.

Description

With three street frontages, the 4.3ha site comprises three warehouses, constructed over various periods, and a large container rated hardstand.

ASSET SUMMARY		
Current book value		\$73.4m
Capitalisation rate		4.50%
GLA (sqm)		20,051
Site area (ha)		4.3
WALE (years)		3.9
Occupancy		100%
Industrial sub-sector		Transport Logistics
Site cover		47%_
Zoning		IN1 - General Industrial
Year constructed/major refurbishment		1975
TENANCY SUMMARY	EXPIRY	AREA (SQM)
K&S Freighters	FY25	11,232
Lesandu	FY30	8,818
VALUATION SUMMARY		
Book value		\$73.4m
Most recent external valuation		\$73.4m
Valuation date		December 2022
Valuer		Knight Frank
Capitalisation rate (last external valuation)		4.50%



67-69 Mandoon Road, Girraween

Location

The 4.9ha site is situated in the established and strategic industrial market of Girraween, which is considered a core Western Sydney last mile growth precinct. It offers direct access to key arterials and is within a short drive from residential areas experiencing robust population growth.

Description

The site includes two cold storage warehouses providing ambient, refrigerated and freezer facilities that can operate at -20 degrees Celsius. This appeals to a broad range of cold store users. Warehouse A offers internal clearance up to 10.4m and is accessed via nine raised docks. Warehouse B provides internal clearance up to 11.3m and can be accessed via 13 raise docks.

ASSET SUMMART		
Current book value		\$84.0m
Capitalisation rate		4.75%
GLA (sqm)		25,418
Site area (ha)		4.9
WALE (years)		4.9
Occupancy		100%
Industrial sub-sector		Cold Storage
Site cover		51%
Zoning		IN1 - General Industrial
Year constructed/major refurbishment		~1960/2010
TENANCY SUMMARY	EXPIRY	AREA (SQM)
Bidfoods	FY28	25,418
VALUATION SUMMARY		
Book value		\$84.0m
Most recent external valuation		\$90.3m
Valuation date		June 2021
Valuer		Savills
Capitalisation rate (last external valuation)		4.50%



74-94 Newton Road, Wetherill Park

Location

Wetherill Park is located in Sydney's outer central west industrial region with access to the M4, M5 and M7 motorways.

Description

The property is a high capacity logistics facility that includes a 28m high clearance warehouse. The low site cover provides an opportunity to develop a new c.30,000sqm facility.

ASSET SUMMARY		
Current book value		\$39.0m
Capitalisation rate		5.25%
GLA (sqm)		16,962
Site area (ha)		5.2
WALE (years)		3.6
Occupancy		100%
Industrial sub-sector		Distribution Centre
Site cover		33%
Zoning		IN1 - General Industrial
Year constructed/major refurbishment		1998
TENANCY SUMMARY	EXPIRY	AREA (SQM)
Weir Minerals	FY27	15,378
ITW Australia	FY23	1,584
VALUATION SUMMARY		
Book value		\$39.0m
Most recent external valuation		\$39.0m
Valuation date		December 2021
Valuer		Knight Frank
Capitalisation rate (last external valuation)		4.75%



160 Newton Road, Wetherill Park

Location

The property is situated on the northern end of Newton Road in the established industrial precinct of Wetherill Park within close proximity to the M7, M4 and M5 junctions. CIP owns the adjoining 164 Newton Road and 8 Hexham Place, consolidating a 5.3ha land holding.

Description

The warehouse is fully ESFR sprinklered, serviced by office amenities and provides a combination of underground and on-grade parking. Access to the warehouse area is via a combination of on-grade roller shutters and docks. The property benefits from two street frontages to Newton Road and Hexham Place allowing truck thoroughfare and separate access for split tenancies.

ASSET SUMMART		
Current book value		\$41.0m
Capitalisation rate		4.50%
GLA (sqm)		13,233
Site area (ha)		2.2
WALE (years)		5.8
Occupancy		100%
Industrial sub-sector		Distribution Centre
Site cover		60%
Zoning		IN1 - General Industrial
Year constructed/major refurbishment		1980
TENANCY SUMMARY	EXPIRY	AREA (SQM)
Luxo Living	FY29	13,233
VALUATION SUMMARY		
Book value		\$41.0m
Most recent external valuation		\$41.0m
Valuation date		December 2022
Valuer		Colliers
Capitalisation rate (last external valuation)		4.50%



164 Newton Road, Wetherill Park

Location

The property is situated on the northern end of Newton Road in the established industrial precinct of Wetherill Park within close proximity to the M7, M4 and M5 junctions. The asset adjoins CIP's owned 160 Newton Road and consolidates a 4.6ha land holding. CIP owns the adjoining 160 Newton Road and 8 Hexham Place, consolidating a 5.3ha land holding.

Description

The asset provides two buildings of 5,491sqm and 6,392sqm and are both serviced by office amenities and provide fully enclosed individual hardstands. The front building (166 Newton Road) provides an internal clearance of up to 10.5m, has a 5 tonne gantry crane and offers a substantial awning. The rear building (164 Newton Road), is fully sprinklered with internal clearance of up to 10.5m. Access to the warehouse area is via a combination of on-grade roller shutter doors, 2 finger docks and features full drive around access.

ASSET SUMMARY		
Current book value		\$39.0m
Capitalisation rate		4.50%
GLA (sqm)		11,883
Site area (ha)		2.2
WALE (years)		2.0
Occupancy		100%
Industrial sub-sector		Distribution Centre
Site cover		54%
Zoning		IN1 - General Industrial
Year constructed/major refurbishment		~1990/2000
TENANCY SUMMARY	EXPIRY	AREA (SQM)
Baxter Healthcare	FY25	6,392
North Fork	FY25	5,491
VALUATION SUMMARY		
Book value		\$39.0m
Most recent external valuation		\$39.0m
Valuation date		December 2022
Valuer		Colliers
Capitalisation rate (last external valuation)		4.50%



8 Hexham Place, Wetherill Park

Location

The property is situated on the northern end of Newton Road in the established industrial precinct of Wetherill Park within close proximity to the M7, M4 and M5 junctions. The asset adjoins CIP's recently acquired 160 and 164-166 Newton Road assets, increasing street frontage to Hexham place and consolidating a 5.3ha land holding.

Description

The property comprises a modern, fully sprinklered industrial warehouse providing 3,217sqm of GLA on a 6,560sqm site. The site sits at the end of a cul-de-sac allowing flexible access to the front facing on-grade roller doors.

ASSET SUMMART		
Current book value		\$12.2m
Capitalisation rate		4.25%
GLA (sqm)		3,217
Site area (ha)		0.7
WALE (years)		0.9
Occupancy		100%
Industrial sub-sector		Distribution Centre
Site cover		49%
Zoning		IN1 - General Industrial
Year constructed/major refurbishment		1994
TENANCY SUMMARY	EXPIRY	AREA (SQM)
Amgrow	FY24	3,217
VALUATION SUMMARY		
Book value		\$12.2m
Most recent external valuation		\$12.2m
Valuation date		December 2021
Valuer		Knight Frank
Capitalisation rate (last external valuation)		3.75%



52-74 Quarry Road, Erskine Park*

Location

Erskine Park is an established industrial suburb, c.45km west of the Sydney CBD, close to the junction of the M4 and M7 motorways.

Description

The property consists of two modern, drive-through warehouses with associated offices that were completed in late 2014. Warehouse amenity benefits from EFSR rated sprinkler systems. The site includes 74 car spaces.

AGGET GOTTINIART		
Current book value		\$14.4m
Capitalisation rate		4.25%
GLA (sqm)		4,131
Site area (ha)		1.0
WALE (years)		3.9
Occupancy		100%
Industrial sub-sector		Distribution Centre
Site cover		41%
Zoning		N1 - General Industrial
Year constructed/major refurbishment		2014
TENANCY SUMMARY	EXPIRY	AREA (SQM)
One Stop Warehouse	FY27	4,131
VALUATION SUMMARY		
Book value		\$14.4m
Most recent external valuation (100%)		\$31.0m
Valuation date		June 2022
Valuer		Colliers
Capitalisation rate (last external valuation)		3.75%



8 Penelope Crescent, Arndell Park

Location

Situated in the M7 Business Hub at Eastern Creek, near the M4 and M7 motorways in Sydney's west.

Description

The property consists of a modern warehouse with 9.5m internal clearance and associated offices refurbished in 2010. A large external undercover storage area of over 950sqm complements surrounding hardstand and parking amenity for 60 cars and 16 trucks.

ACCET COMMAN		
Current book value		\$32.0m
Capitalisation rate		4.50%
GLA (sqm)		11,420
Site area (ha)		2.0
WALE (years)		4.7
Occupancy		100%
Industrial sub-sector		Distribution Centre
Site cover		57%
Zoning		IN1 - General Industrial
Year constructed/major refurbishment		2010
TENANCY SUMMARY	EXPIRY	AREA (SQM)
YHI Australia	FY28	11,420
VALUATION SUMMARY		
Book value		\$32.0m
Most recent external valuation		\$32.0m
Valuation date		December 2022
Valuer		Colliers
Capitalisation rate (last external valuation)		4.50%



29 Penelope Crescent, Arndell Park

Location

Located 35km west of the Sydney CBD providing excellent connectivity with direct access to the Great Western Highway and M4 motorways and connects to WestConnex, NorthConnex, M7, M2 and M5 motorway arterials providing a large distribution network to the growing population of western Sydney.

Description

The 1.9ha site offers 9,400sqm modern warehouse and office facility. The 8,271sqm warehouse features high-clearance warehousing, six on-grade roller doors, two recess docks, full drive around access, ESFR sprinklers and ample yard circulation space.

ASSET SUMMARY		
Current book value		\$30.0m
Capitalisation rate		4.50%
GLA (sqm)		9,419
Site area (ha)		1.9
WALE (years)		0.9
Occupancy		100%
Industrial sub-sector		Distribution Centre
Site cover		50%
Zoning		IN1 - General Industrial
Year constructed/major refurbishment		2006
TENANCY SUMMARY	EXPIRY	AREA (SQM)
Jaybro	FY24	9,419
VALUATION SUMMARY		
Book value		\$30.0m
Most recent external valuation		\$30.0m
Valuation date		December 2022
Valuer		Colliers
Capitalisation rate (last external valuation)		4.50%



29 Glendenning Road, Glendenning*

Location

Glendenning is an established industrial precinct in north western Sydney, located at the intersection of the M7 and M2 motorways.

Description

The property consists of warehousing, manufacturing, and head office facilities with large driveway access. The site is utilised as Green's General Food head office and has potential surplus developable land.

	\$35.4m
	4.25%
	11,516
	2.6
	5.9
	100%
	Manufacturing
	44%
	IN1 - General Industrial / SP2 - Infrastructure
	~1975
EXPIRY	AREA (SQM)
FY29	11,516
	\$35.4m
	\$71.7m
	December 2021
	JLL
	3.75%



75 Owen Street, Glendenning

Location

Glendenning is an established industrial precinct located at the intersection of the M7 and M2 motorways.

Description

The property is a modern, industrial warehouse with associated office space constructed in 2009. Container access is provided via four roller shutter doors while the office accommodation is divided over two levels with staff amenity. The site further benefits from three street access points.

ASSET SUMMART		
Current book value		\$17.1m
Capitalisation rate		4.25%
GLA (sqm)		4,670
Site area (ha)		0.8
WALE (years)		3.3
Occupancy		100%
Industrial sub-sector		Distribution Centre
Site cover		58%
Zoning		IN2 - Light Industrial
Year constructed/major refurbishment		2009
TENANCY SUMMARY	EXPIRY	AREA (SQM)
Soudal Australia	FY26	4,670
VALUATION SUMMARY		
Book value		\$17.1m
Most recent external valuation		\$17.0m
Valuation date		December 2021
Valuer		CBRE
Capitalisation rate (last external valuation)		3.75%



8 Lexington Drive, Bella Vista*

Location

The asset is located 40km north of the Sydney CBD in a market with limited warehousing stock benefiting from 'last mile' characteristics, surrounded by business parks and residential. surrounded by business parks and residential. The asset provides excellent connectivity to the M2 and M7 motorways.

Description

The 1.7ha site offers 8,741sqm of modern warehouse and office space. The generic warehouse provides semi-trailer access via two access points and the internal clearance of approximately 12 metres. The superior location and connectivity of the asset suits the operations of Amazon's last mile delivery network.

ACCET COMMAN		
Current book value		\$18.2m
Capitalisation rate		4.25%
GLA (sqm)		4,458
Site area (ha)		0.9
WALE (years)		9.3
Occupancy		100%
Industrial sub-sector		Distribution Centre
Site cover		51%
Zoning		B7 - Business Parks
Year constructed/major refurbishment		2016/2022
TENANCY SUMMARY	EXPIRY	AREA (SQM)
Amazon	FY32	4,458
VALUATION SUMMARY		
Book value		\$18.2m
Most recent external valuation (100%)		\$38.0m
Valuation date		June 2022
Valuer		CBRE
Capitalisation rate (last external valuation)		3.75%



2 Woolworths Way, Warnervale

Location

Located within the Warnervale Business Park. Positioned near the M1 Freeway, 2 Woolworths Way is approximately 65km south of Newcastle and 95km north of Sydney.

Description

Constructed in 2006 and with low site coverage of 23%, 2 Woolworths Way comprises a high quality, temperature controlled distribution centre. The warehouse includes 9.5m to 13.5me clearances, 47 loading dock levellers and 18 finger docks supporting some 800 daily truck movements. The property benefits from 482 car spaces and hardstand.

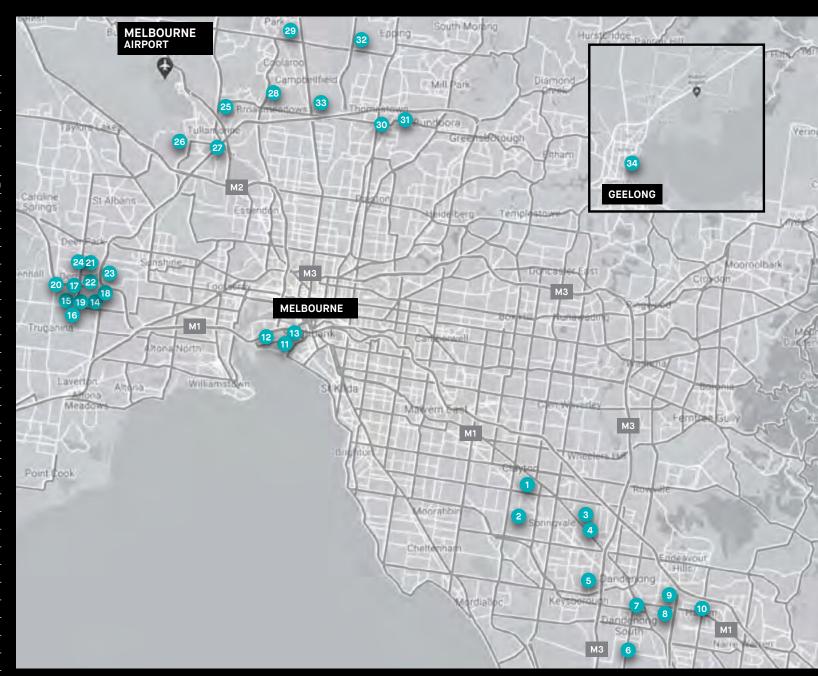
ASSET SUMMART		
Current book value		\$120.0m
Capitalisation rate		5.25%
GLA (sqm)		54,196
Site area (ha)		23.2
WALE (years)		8.6
Occupancy		100%
Industrial sub-sector		Distribution Centre
Site cover		23%
Zoning		IN1 - General Industrial
Year constructed/major refurbishment		2006
TENANCY SUMMARY	EXPIRY	AREA (SQM)
Woolworths	FY32	54,196
VALUATION SUMMARY		
Book value		\$120.0m
Most recent external valuation		\$120.0m
Valuation date		December 2021
Valuer		CBRE
Capitalisation rate (last external valuation)		4.75%



31 | Centuria Industrial REIT - Property Compendium HY23 NSW VIC QLD ACT WA SA

Victoria portfolio

- 1 Telstra Data centre Complex, Clayton
- 2 590 Heatherton Road, Clayton South
- 3 207–219 Browns Road, Noble Park
- 4 4 500 Princes Highway, Noble Park
- 5 102–128 Bridge Road, Keysborough
- 6 324–332 Frankston–Dandenong Road, Dandenong South
- 7 95-105 South Gippsland Hwy, Dandenong South
- 8 7 14-17 Dansu Court, Hallam
- 9 812-13 Dansu Court, Hallam
- 10 31-35 Hallam South Road, Hallam
- 11 51-65 Wharf Road, Port Melbourne
- 12 43-49 Wharf Road, Port Melbourne
- 13 870 Lorimer Street, Port Melbourne
- 14 45 Fulton Drive, Derrimut
- 15 140 Fulton Drive, Derrimut
- 16 346 Boundary Road, Derrimut
- 17 85 Fulton Drive, Derrimut
- 18 95 Fulton Drive, Derrimut
- 19 30 Fulton Drive, Derrimut
- 20 513 Mt Derrimut Road, Derrimut
- 21 179 Studley Court, Derrimut
- 22 159-169 Studley Court, Derrimut
- 23 119 Studley Court, Derrimut
- 24 69 Studley Court, Derrimut
- 25 1 International Drive, Westmeadows
- 26 51-73 Lambeck Drive, Tullamarine
- 27 9 Fellowes Court, Tullamarine
- 28 110 Northcorp Boulevard, Broadmeadows
- 29 24-32 Stanley Drive, Somerton
- 30 49 Temple Drive, Thomastown
- 31 2 Keon Parade, Keon Park
- 32 40 Scanlon Drive, Epping
- 33 90-118 Bolinda road, campbellfield
- 34 75-95 & 105 Corio Quay Road, North Geelong



Telstra Data Centre Complex, Clayton

Location

Situated in the northwestern end of Clayton, an established industrial pocket in south east Melbourne, approximately 25km from the CBD.

Description

The 3.2ha Telstra Data centre incorporates 10 buildings, including Telstra's new generation 12.7 MW data centre facilities and administrative buildings. The assets operate as a Tier 3 data centre with power feeds from multiple substations and associated power infrastructure. The property has capacity to generate 20.0 MW. The site has potential for future development, providing an opportunity to work with Telstra to explore better use of the surplus land, including the option for a future data centre or commercial development.

ASSET SUMMART		
Current book value		\$500.0m
Capitalisation rate		4.00%
GLA (sqm)		26,934
Site area (ha)		3.2
WALE (years)		27.7
Occupancy		100%
Industrial sub-sector		Data Storage
Site cover		84%
Zoning		Industrial 1
Year constructed/major refurbishment		1980/2013
TENANCY SUMMARY	EXPIRY	AREA (SQM)
Telstra	FY51	26,934
VALUATION SUMMARY		
Book value		\$500.0m
Most recent external valuation		\$500.0m
Valuation date		December 2022
Valuer		JLL
Capitalisation rate (last external valuation)		4.00%



590 Heatherton Road, Clayton South

Location

The 1.6ha site is located in the highly desirable infill location of Clayton South which is 27km from the Melbourne CBD. This location provides operators excellent access to major arterial roads including the Princes Highway, Monash Highway and the Eastlink.

Description

The property provides a 9,575sqm of modern warehousing space. The improvements are of a high quality and the fully sprinklered facility offers 9m of internal clearance, ample roller shutter doors, corporate office and truck circulation space.

ACCET COMMAN		
Current book value		\$27.5m
Capitalisation rate		4.50%
GLA (sqm)		9,575
Site area (ha)		1.6
WALE (years)		9.0
Occupancy		100%
Industrial sub-sector		Distribution Centre
Site cover		60%
Zoning		Industrial 1
Year constructed/major refurbishment		2011
TENANCY SUMMARY	EXPIRY	AREA (SQM)
Aurora Australis Holdings Pty Ltd	FY32	9,575
VALUATION SUMMARY		
Book value		\$27.5m
Most recent external valuation		\$27.5m
Valuation date		June 2022
Valuer		Savills
Capitalisation rate (last external valuation)		4.00%



207-219 Browns Road, Noble Park

Location

The property is located on the south eastern side of Browns Road, c.350m north east of the Princes Highway and 30km south of Melbourne CBD. The property adjoins an existing asset owned by CIP, at 500 Princes Highway.

Description

Improvements consist of a multi-unit industrial estate (seven units). The warehouse facility fronting Browns Road and the rear office warehouse units were constructed in 1996, the sawtooth warehouse component situated to the centre of the site was constructed around 1967.

	\$65.0m
	5.00%
	43,321
	5.8
	4.0
	100%
	Distribution Centre
	74%
	Commercial 2
	1996
EXPIRY	AREA (SQM)
FY28	34,031
FY25	9,290
	\$65.0m
	\$65.0m
	December 2021
	JLL
	4.38%
	FY28



500 Princes Highway, Noble Park

Location

Situated some 30km south east of the Melbourne CBD, the property is located on the north side of the Princes Highway, with close proximity to the M3 and M1 Motorways. The property adjoins the CIP asset at 207-219 Browns Road, Noble Park.

Description

500 Princes Highway comprises three freestanding buildings including an office of some 3,990sqm over the ground floor and two levels, a two-level laboratory of 1,280sqm, and a warehouse with GLA of 8,507sqm. The warehouse offers internal clearance of up to nine metres and is serviced for dangerous goods.

ASSET SUMMARY		
Current book value		\$36.5m
Capitalisation rate		5.25%
GLA (sqm)		14,133
Site area (ha)		4.2
WALE (years)		3.5
Occupancy		100%
Industrial sub-sector		Transport Logistics
Site cover		33%
Zoning		Commercial 2
Year constructed/major refurbishment		1992
TENANCY SUMMARY	EXPIRY	AREA (SQM)
Morrows Freightliners	FY29	8,507
Fulton Hogan	FY25	2,851
VALUATION SUMMARY		
Book value		\$36.5m
Most recent external valuation		\$36.5m
Valuation date		June 2022
Valuer		Cushman & Wakefield
Capitalisation rate (last external valuation)		4.75%



102-128 Bridge Road, Keysborough


Location

Approximately 30km south east of the Melbourne CBD, in close proximity to the East Link Freeway.

Description

The property comprises a purpose built industrial cold store facility, and a modern industrial estate of varying building sizes. The site benefits from dual street access.

ASSET SUMMARY		
Current book value		\$52.8m
Capitalisation rate		5.25%
GLA (sqm)		24,740
Site area (ha)		4.7
WALE (years)		1.6
Occupancy		100%
Industrial sub-sector		Transport Logistics
Site cover		53%
Zoning		Industrial 1
Year constructed/major refurbishment		1975
TENANCY SUMMARY	EXPIRY	AREA (SQM)
Vincent Cold Storage	FY25	8,634
GD Holding International	FY24	4,607
VALUATION SUMMARY		
Book value		\$52.8m
Most recent external valuation		\$52.8m
Valuation date		December 2022
Valuer		Savills
Capitalisation rate (last external valuation)		5.25%



324-332 Frankston-Dandenong Road, Dandenong South

Location

Located within a well-established industrial precinct, approximately 39km south east from the Melbourne CBD. The asset is in close proximity to Eastlink, South Gippsland Highway and Greens Road.

Description

The property consists of three standalone buildings, each with separate road access, offering high clearance, functional warehouses and associated offices.

ASSET SUMMART		
Current book value		\$58.5m
Capitalisation rate		4.50%
GLA (sqm)		28,631
Site area (ha)		5.7
WALE (years)		4.5
Occupancy		100%
Industrial sub-sector		Distribution Centre
Site cover		50%
Zoning		Industrial 1
Year constructed/major refurbishment		1998
TENANCY SUMMARY	EXPIRY	AREA (SQM)
Complete Supply Co	FY27	28,631
VALUATION SUMMARY		
Book value		\$58.5m
Most recent external valuation		\$58.5m
Valuation date		June 2022
Valuer		Savills
Capitalisation rate (last external valuation)		4.13%



95-105 South Gippsland Hwy, Dandenong South*

Location

Dandenong South is a well-established and tightly held industrial market in Melbourne's south east. The well-connected infill location of the site provides access to four independent freeway interchanges on the Eastlink and South Gippsland Hwy.

Description

The brand new development, known as SouthSide Industrial Estate, comprises six modern industrial units totalling 40,380sqm of lettable area. The asset offers 11.5m internal clearance with 10m cantilevered awnings, EFSR sprinklers and is developed to a Green Building Council of Australia Design & As Built v1.3 5-Star Green Star rating.

ASSET SUMMARY		
Current book value		\$50.6m
Capitalisation rate		4.13%
GLA (sqm)		20,265
Site area (ha)		4.1
WALE (years)		4.1
Occupancy		100%
Industrial sub-sector		Distribution Centre
Site cover		50%
Zoning		Commercial 2
Year constructed/major refurbishment		2022
TENANCY SUMMARY	EXPIRY	AREA (SQM)
Orora Limited	FY26	6,802
SMYBB	FY26	5,212
VALUATION SUMMARY		
Book value		\$50.6m
Most recent external valuation (Development WIP)		\$65.1m
Valuation date		June 2022
Valuer		Savills
Capitalisation rate (last external valuation)		n.a



14-17 Dansu Court, Hallam

Location

Located within an established industrial precinct, some 30km south east of Melbourne CBD. Adjacent to the Princes Highway, the property has good connectivity to the South Gippsland Freeway and M1 Motorway. It adjoins CIP's 12-13 Dansu Court.

Description

The property comprises a large, high clearance warehouse of 15,333sqm, offices of 1,737sqm and 140 car spaces. It accommodates a combination of on-grade and levelled docks, while supporting multiple vehicle movements via dual street access.

AGGET GOMINIART		
Current book value		\$37.5m
Capitalisation rate		4.50%
GLA (sqm)		17,070
Site area (ha)		3.7
WALE (years)		6.8
Occupancy		100%
Industrial sub-sector		Transport Logistics
Site cover		46%
Zoning		Industrial 1
Year constructed/major refurbishment		1992
TENANCY SUMMARY	EXPIRY	AREA (SQM)
Buzz Supplies	FY30	17,070
VALUATION SUMMARY		
Book value		\$37.5m
Most recent external valuation		\$37.5m
Valuation date		June 2022
Valuer		Colliers
Capitalisation rate (last external valuation)		4.00%



12-13 Dansu Court, Hallam

Location

Situated within the established south eastern industrial precinct of Hallam, approximately 30km from the Melbourne CBD. The property is adjacent to the Princes Highway and adjoins CIP's property at 14-17 Dansu Court.

Description

The property comprises a modern, semi-detached office of 3,011sqm and a high clearance distribution facility of 8,515sqm, with 8.5m internal clearance.

ASSET SUMMART		
Current book value		\$26.5m
Capitalisation rate		4.50%
GLA (sqm)		11,526
Site area (ha)		2.8
WALE (years)		5.8
Occupancy		100%
Industrial sub-sector		Distribution Centre
Site cover		41%
Zoning		Industrial 1
Year constructed/major refurbishment		1992
TENANCY SUMMARY	EXPIRY	AREA (SQM)
Dormakaba	FY29	11,526
VALUATION SUMMARY		
Book value		\$26.5m
Most recent external valuation		\$26.5m
Valuation date		June 2022
Valuer		Colliers
Capitalisation rate (last external valuation)		4.00%



31-35 Hallam South Road, Hallam

Location

The site provides good access to major arterial roads including the Princes Highway, South Gippsland Highway and Monash Freeway.

Description

The asset is an older style manufacturing facility constructed in ~1980 and includes two standalone office/warehouse facilities totalling 4,810sqm on a 1.6ha site, providing CIP repositioning opportunities in the medium term.

AGGET GOMMART		
Current book value		\$6.2m
Capitalisation rate		6.00%
GLA (sqm)		4,810
Site area (ha)		1.3
WALE (years)		3.7
Occupancy		100%
Industrial sub-sector		Transport Logistics
Site cover		37%
Zoning		Industrial 1
Year constructed/major refurbishment		~1980
TENANCY SUMMARY	EXPIRY	AREA (SQM)
MaxiTRANS	FY27	4,810
VALUATION SUMMARY		
Book value		\$6.2m
Most recent external valuation		\$6.2m
Valuation date		July 2021
Valuer		Cushman & Wakefield
Capitalisation rate (last external valuation)		5.75%



51-65 Wharf Road, Port Melbourne

Location

The 0.6ha site is located in the highly desirable infill location of Port Melbourne, which is 6km from the Melbourne CBD. The asset provides excellent connectivity with direct access to the Westgate Freeway located just off Todd Road providing links with the Tullamarine Freeway via CityLink and the Monash Freeway.

Description

The asset was completed in 2008 and provides a 3,092sqm of clear span, modern warehousing space and 539sqm of enclosed canopy. The improvements are of a high quality and the fully sprinklered facility offers 10m of internal clearance. The generic, rectangular facility provides numerous access points across the western, southern and eastern elevations. The property also provides 325sqm of modern office accommodation over two levels and amenities.

ACCET COMMAN		
Current book value		\$22.0m
Capitalisation rate		4.25%
GLA (sqm)		3,720
Site area (ha)		0.6
WALE (years)		0.5
Occupancy		100%
Industrial sub-sector		Distribution Centre
Site cover		62%
Zoning		Commercial 2
Year constructed/major refurbishment		2008
TENANCY SUMMARY	EXPIRY	AREA (SQM)
LSH Auto	FY24	3,720
VALUATION SUMMARY		
Book value		\$22.0m
Most recent external valuation		\$22.0m
Valuation date		September 2021
Valuer		Savills
Capitalisation rate (last external valuation)		4.00%



43-49 Wharf Road, Port Melbourne

Location

The highly desirable infill location of Port Melbourne, which is 6km from the Melbourne CBD. The asset provides excellent connectivity with direct access to the Westgate Freeway located just off Todd Road, providing links with the Tullamarine Freeway via CityLink and the Monash Freeway.

Description

The asset was constructed in 2008 and provides 1,694sqm of clear span, modern warehousing space and 672sqm of office accommodation. The improvements are of a high quality and the fully sprinklered facility offers 10m of internal clearance. The generic, rectangular facility provides numerous access points across the western and southern elevations.

ACCET COMMENT		
Current book value		\$11.5m
Capitalisation rate		4.25%
GLA (sqm)		2,378
Site area (ha)		0.4
WALE (years)		0.6
Occupancy		100%
Industrial sub-sector		Distribution Centre
Site cover		66%
Zoning		Commercial 2
Year constructed/major refurbishment		2003
TENANCY SUMMARY	EXPIRY	AREA (SQM)
Supacat	FY24	2,378
VALUATION SUMMARY		
Book value		\$11.5m
Most recent external valuation		\$11.5m
Valuation date		December 2021
Valuer		Savills
Capitalisation rate (last external valuation)		4.25%



870 Lorimer Street, Port Melbourne

Location

The asset provides excellent connectivity with direct access to the Westgate Freeway located just off Todd Road, providing links with the Tullamarine Freeway via CityLink and the Monash Freeway. The property is located in the highly sought after Lorimer precinct on the doorstep of the Melbourne CBD, directly opposite a number of residential towers.

Description

The property consists of a 1,686sqm office over two levels overlooking Lorimer Street and a 754sqm concrete panel warehouse to the rear. There are 52 on-grade car spaces on title.

AGGET GOMMART		
Current book value		\$18.0m
Capitalisation rate		4.25%
GLA (sqm)		2,392
Site area (ha)		0.3
WALE (years)		1.3
Occupancy		100%
Industrial sub-sector		Distribution Centre
Site cover		70%
Zoning		Capital City Zone 4
Year constructed/major refurbishment		c.2005
TENANCY SUMMARY	EXPIRY	AREA (SQM)
Wellcom	FY24	2,392
VALUATION SUMMARY		
Book value		\$18.0m
Most recent external valuation		\$18.0m
Valuation date		October 2021
Valuer		Savills
Capitalisation rate (last external valuation)		4.00%



Location

An established industrial market c.20km west of the Melbourne CBD within close proximity to major arterials including Boundary Road, Princes Freeway and the Western Ring Road.

Description

The purpose-built distribution facility includes an attached office and showroom fronting Fulton Drive with ample car parking onsite. It has a high clearance functional warehouse with a combination of on-grade doors and docks.

ASSET SUMMARY		
Current book value		\$25.7m
Capitalisation rate		4.50%
GLA (sqm)		11,405
Site area (ha)		2.0
WALE (years)		5.7
Occupancy		100%
Industrial sub-sector		Distribution Centre
Site cover		57%
Zoning		Industrial 2
Year constructed/major refurbishment		2003
TENANCY SUMMARY	EXPIRY	AREA (SQM)
Brightlite Nominees	FY29	11,405
VALUATION SUMMARY		
Book value		\$25.7m
Most recent external valuation		\$25.5m
Valuation date		June 2022
Valuer		Colliers
Capitalisation rate (last external valuation)		4.13%



Location

Approximately c.20km from Melbourne's CBD, within the western industrial precinct, providing good connectivity to the Western Freeway, the Port of Melbourne and CBD.

Description

The high-quality refrigerated distribution centre has freezer facilities that can operate at -25 degrees celsius. The asset also includes cross dock loading and an administration office. It has undeveloped land, providing an opportunity to expand operations to meet future demand.

ASSET SUMMARY		
Current book value		\$62.5m
Capitalisation rate		4.50%
GLA (sqm)		10,848
Site area (ha)		3.4
WALE (years)		3.7
Occupancy		100%
Industrial sub-sector		Cold Storage
Site cover		32%
Zoning		Industrial 2
Year constructed/major refurbishment		2010
TENANCY SUMMARY	EXPIRY	AREA (SQM)
RL Sublessor	FY27	10,848
VALUATION SUMMARY		
Book value		\$62.5m
Most recent external valuation		\$62.5m
Valuation date		December 2022
Valuer		Colliers
Capitalisation rate (last external valuation)		4.50%



346 Boundary Road, Derrimut

Location

Derrimut is a well-established industrial market, c.20km west of the Melbourne CBD and provides connectivity to major transport arterials including the Western Freeway and the Western Ring Road.

Description

The property includes a 1,764sqm warehouse providing a truck and trailer servicing facility and a 1,124sqm of office, administration and showroom space on a 2.9ha site. The low site cover and expansive hardstand area provides CIP with longer term potential opportunities for expansion.

ACCET COMMANT		
Current book value		\$11.9m
Capitalisation rate		5.50%
GLA (sqm)		3,888
Site area (ha)		2.9
WALE (years)		1.7
Occupancy		100%
Industrial sub-sector		Transport Logistics
Site cover		13%
Zoning		Industrial 2
Year constructed/major refurbishment		2000
TENANCY SUMMARY	EXPIRY	AREA (SQM)
MaxiTRANS	FY25	3,888
VALUATION SUMMARY		
Book value		\$11.9m
Most recent external valuation		\$11.9m
Valuation date		July 2021
Valuer		Cushman & Wakefield
Capitalisation rate (last external valuation)		5.25%



Location

The property is located in the established industrial market of Derrimut, west of the Melbourne CBD and provides connectivity to major transport arterials including the Western Freeway and the Western Ring Road. The 1.1ha site adds to CIP's substantial land holding within the mostly built-out precinct.

Description

The 1.1ha site offers a 3,050sqm warehouse and 450 sqm office facility. The warehouse provides three on-grade roller doors, loading dock and ample yard for storage. The configuration is functional and generic and would appeal to a wide range of potential users.

ASSET SUMMART		
Current book value		\$7.4m
Capitalisation rate		4.75%
GLA (sqm)		3,419
Site area (ha)		1.1
WALE (years)		4.6
Occupancy		100%
Industrial sub-sector		Distribution Centre
Site cover		31%
Zoning		Industrial 2
Year constructed/major refurbishment		2002
TENANCY SUMMARY	EXPIRY	AREA (SQM)
Orange Equipment	FY28	3,419
VALUATION SUMMARY		
Book value		\$7.4m
Most recent external valuation		\$7.0m
Valuation date		May 2021
Valuer		Cushman & Wakefield
Capitalisation rate (last external valuation)		5.13%



Location

Derrimut is a well-established industrial market, c.20km west of the Melbourne CBD and provides connectivity to major transport arterials including the Western Freeway and the Western Ring Road. The site adjoins CIP owned 85 Fulton Drive and is directly opposite 140 Fulton Drive and 346 Boundary Road. The site further adds scale within the Derrimut sub-market.

Description

Constructed in the early 2000's, the property comprises 4,865sqm of generic, high clearance warehouse, a two-level office of 466sqm and 3,320sqm of concrete hardstand. The warehouse is a combination of dado and full height concrete panel design with access through all elevations. The property is located on a corner site, providing for excellent access and loading ability via multiple on-grade roller shutter doors.

AGGET GOMMAKT		
Current book value		\$12.0m
Capitalisation rate		4.50%
GLA (sqm)		5,331
Site area (ha)		1.0
WALE (years)		1.0
Occupancy		100%
Industrial sub-sector		Distribution Centre
Site cover		53%
Zoning		Industrial 2
Year constructed/major refurbishment		2000
TENANCY SUMMARY	EXPIRY	AREA (SQM)
Fire Rescue Victoria	FY24	5,331
VALUATION SUMMARY		
Book value		\$12.0m
Most recent external valuation		\$12.0m
Valuation date		April 2022
Valuer		Savills
Capitalisation rate (last external valuation)		4.25%



Location

Derrimut is a well-established industrial market, c.20km west of the Melbourne CBD and provides connectivity to major transport arterials including the Western Freeway and the Western Ring Road.

Description

Constructed in 2001, the Property comprises 10,733sqm of generic warehouse and office accommodation. The warehouse is a combination of dado and full height concrete panel design with access through all elevations. The site provides full drive around access with surplus land on the north west corner.

ACCET COMMAN		
Current book value		\$20.8m
Capitalisation rate		5.00%
GLA (sqm)		10,733
Site area (ha)		2.7
WALE (years)		1.0
Occupancy		100%
Industrial sub-sector		Distribution Centre
Site cover		40%
Zoning		Industrial 2
Year constructed/major refurbishment		2001
TENANCY SUMMARY	EXPIRY	AREA (SQM)
Signode Australia	FY24	10,733
VALUATION SUMMARY		
Book value		\$20.8m
Most recent external valuation		\$20.6m
Valuation date		August 2021
Valuer		Savills
Capitalisation rate (last external valuation)		4.50%



513 Mt Derrimut Road, Derrimut

Location

The property is located in the established industrial market of Derrimut, west of the Melbourne CBD and provides connectivity to major transport arterials including the Western Freeway and the Western Ring Road.

Description

Constructed in 2008 the facility consists of a modern high bay warehouse with full drive around configuration, is fully sprinklered and can be accessed via twelve on-grade roller shutters and two recessed docks. The property also includes circa 8,000sqm of 100 tonne container rated hardstand and canopies.

ASSET SUMMARY		
Current book value		\$27.0m
Capitalisation rate		4.50%
GLA (sqm)		12,695
Site area (ha)		2.8
WALE (years)		3.3
Occupancy		100%
Industrial sub-sector		Transport Logistics
Site cover		45%
Zoning		Industrial 2
Year constructed/major refurbishment		2008
TENANCY SUMMARY	EXPIRY	AREA (SQM)
Tasman Logistics	FY26	12,695
VALUATION SUMMARY		
Book value		\$27.0m
Most recent external valuation		\$27.0m
Valuation date		December 2022
Valuer		Colliers
Capitalisation rate (last external valuation)		4.50%



179 Studley Court, Derrimut

Location

The property is located in the established industrial market of Derrimut, west of the Melbourne CBD and provides connectivity to major transport arterials including the Western Freeway and the Western Ring Road. The site adjoins CIP owned 159-169 Studley Court and is across the road from CIP's existing asset of 69 Studley Court adding scale within the strong Derrimut sub-market.

Description

The 2.2ha site comprises 10,105sqm of modern warehouse and office space. Constructed in 2008 the asset offers full drive around access, expansive canopy and an extensive hardstand area. The warehouse is accessed via 13 on-grade roller shutters and four recessed docks. The low site coverage provides expansion opportunities and provides a level of redundancy to accommodate tenant requirements.

AGGET GOMMANT		
Current book value		\$20.5m
Capitalisation rate		4.75%
GLA (sqm)		10,106
Site area (ha)		2.2
WALE (years)		2.4
Occupancy		100%
Industrial sub-sector		Distribution Centre
Site cover		46%
Zoning		Industrial 1
Year constructed/major refurbishment		2008
TENANCY SUMMARY	EXPIRY	AREA (SQM)
Volkswagon Australia	FY25	10,106
VALUATION SUMMARY		
Book value		\$20.5m
Most recent external valuation		\$20.0m
Valuation date		June 2022
Valuer		Colliers
Capitalisation rate (last external valuation)		4.25%



159-169 Studley Court, Derrimut

Location

Derrimut is a well-established industrial market, c.20km west of the Melbourne CBD and provides connectivity to major transport arterials including the Western Freeway and the Western Ring Road. The site adjoins CIP owned 179 Studley Court and is opposite CIP owned 69 Studley Court.

Description

Constructed in 2018 and 2019, the Property comprises 7,726sqm of generic, modern warehouse and office accommodation over two tenancies. The warehouses are constructed of dado and metal sheeting and feature large awnings and extensive hardstand areas.

Capitalisation rate 4.75% GLA (sqm) 7,725 Site area (ha) 1.7 WALE (years) 4.0 Occupancy 100% Industrial sub-sector Distribution Centre Site cover 45% Zoning Industrial of the cover Year constructed/major refurbishment 2018/2019 TENANCY SUMMARY EXPIRY AREA (SQM) Radum FY28 4,497 Silk Logistics FY25 3,228 VALUATION SUMMARY Book value \$18.5m Most recent external valuation \$18.5m Valuation date June 2022 Valuer Colliers	ASSET SUMMARY		
GLA (sqm) 7,725 Site area (ha) 1.7 WALE (years) 4.0 Occupancy 100% Industrial sub-sector Distribution Centre Site cover 45% Zoning Industrial 1 Year constructed/major refurbishment 2018/2019 TENANCY SUMMARY EXPIRY AREA (SQM) Radum FY28 4,497 Silk Logistics FY25 3,228 VALUATION SUMMARY SI8.5m Most recent external valuation \$18.5m Valuation date June 2022 Valuer Colliers Capitalisation rate (last external 4.25%	Current book value		\$18.5m
Site area (ha) 1.7 WALE (years) 4.0 Occupancy 100% Industrial sub-sector Distribution Centres Site cover 45% Zoning Industrial of the sector Year constructed/major refurbishment 2018/2019 TENANCY SUMMARY EXPIRY AREA (SQM) Radum FY28 4,497 Silk Logistics FY25 3,228 VALUATION SUMMARY Silk Sm Most recent external valuation \$18.5m Valuation date June 2022 Valuer Colliers Capitalisation rate (last external 4.25%	Capitalisation rate		4.75%
WALE (years) Occupancy Industrial sub-sector Site cover Zoning Industrial or refurbishment TENANCY SUMMARY Radum FY28 Silk Logistics FY25 Silk Logistics FY25 Sok value Most recent external valuation Valuation date Valuer Capitalisation rate (last external	GLA (sqm)		7,725
Occupancy Industrial sub-sector Site cover Zoning Year constructed/major refurbishment TENANCY SUMMARY Radum FY28 Silk Logistics FY25 Silk Logistics FY25 Sok value Most recent external valuation Valuation date Valuer Capitalisation rate (last external	Site area (ha)		1.7
Industrial sub-sector Site cover Zoning Industrial 1 Year constructed/major refurbishment TENANCY SUMMARY Radum FY28 Silk Logistics FY25 Silk Logistics FY25 Sok value Most recent external valuation Valuation date Valuer Capitalisation rate (last external	WALE (years)		4.0
Site cover 45% Zoning Industrial 1 Year constructed/major refurbishment 2018/2019 TENANCY SUMMARY EXPIRY AREA (SQM) Radum FY28 4,497 Silk Logistics FY25 3,228 VALUATION SUMMARY Book value \$18.5m Most recent external valuation \$18.5m Valuation date June 2022 Valuer Colliers Capitalisation rate (last external 4.25%	Occupancy		100%
Zoning Industrial 1 Year constructed/major refurbishment 2018/2019 TENANCY SUMMARY EXPIRY AREA (SQM) Radum FY28 4,497 Silk Logistics FY25 3,228 VALUATION SUMMARY Book value \$18.5m Most recent external valuation \$18.5m Valuation date June 2022 Valuer Colliers Capitalisation rate (last external	Industrial sub-sector		Distribution Centre
Year constructed/major refurbishment TENANCY SUMMARY Radum FY28 Silk Logistics FY25 Silk Logistics FY25 VALUATION SUMMARY Book value Most recent external valuation Valuation date Valuer Capitalisation rate (last external	Site cover		45%
refurbishment TENANCY SUMMARY EXPIRY AREA (SQM) Radum FY28 4,497 Silk Logistics FY25 3,228 VALUATION SUMMARY Book value \$18.5m Most recent external valuation \$18.5m Valuation date June 2022 Valuer Colliers Capitalisation rate (last external 4.25%	Zoning		Industrial 1
Radum FY28 4,497 Silk Logistics FY25 3,228 VALUATION SUMMARY Book value \$18.5m Most recent external valuation \$18.5m Valuation date June 2022 Valuer Colliers Capitalisation rate (last external	•		2018/2019
Silk Logistics FY25 3,228 VALUATION SUMMARY Book value \$18.5m Most recent external valuation \$18.5m Valuation date June 2022 Valuer Colliers Capitalisation rate (last external	TENANCY SUMMARY	EXPIRY	AREA (SQM)
VALUATION SUMMARY Book value \$18.5m Most recent external valuation \$18.5m Valuation date June 2022 Valuer Colliers Capitalisation rate (last external	Radum	FY28	4,497
Book value \$18.5m Most recent external valuation \$18.5m Valuation date June 2022 Valuer Colliers Capitalisation rate (last external	Silk Logistics	FY25	3,228
Most recent external valuation \$18.5m Valuation date June 2022 Valuer Colliers Capitalisation rate (last external	VALUATION SUMMARY		
Valuation date Valuer Capitalisation rate (last external 4 25%	Book value		\$18.5m
Valuer Colliers Capitalisation rate (last external	Most recent external valuation		\$18.5m
Capitalisation rate (last external	Valuation date		June 2022
1 25%	Valuer		Colliers
			4.25%



119 Studley Court, Derrimut

Location

Derrimut is a well-established industrial market, c.20km west of the Melbourne CBD and provides connectivity to major transport arterials including the Western Freeway and the Western Ring Road. The site adjoins CIP owned 159-169 Studley Court and is across the road from CIP owned 69 Studley Court.

Description

Constructed in 2010, the Property comprises 5,419sqm of generic, modern warehouse and office accommodation over two tenancies. The warehouses are constructed of dado and metal sheeting and feature large awnings and extensive hardstand areas

ASSET SUMMARY		
Current book value		\$12.4m
Capitalisation rate		4.50%
GLA (sqm)		5,497
Site area (ha)		1.2
WALE (years)		0.3
Occupancy		100%
Industrial sub-sector		Distribution Centre
Site cover		46%
Zoning		Industrial 1
Year constructed/major refurbishment		2010
TENANCY SUMMARY	EXPIRY	AREA (SQM)
MRL Technologies	FY23	5,497
VALUATION SUMMARY		
Book value		\$12.4m
Most recent external valuation		\$12.4m
Valuation date		July 2022
Valuer		Savills
Capitalisation rate (last external valuation)		4.50%



69 Studley Court, Derrimut*

Location

Derrimut is an established industrial precinct, c.20km west of the Melbourne CBD. The property can be accessed via both the Western Ring Road and Westgate Freeway.

Description

The property is a modern freestanding office and warehouse facility, completed in 2008. It comprises office accommodation positioned over two levels and a high clearance warehouse benefitting from large canopies and large container rated hardstand and truck weighbridge. Access to the warehouse is via 18 roller doors, providing a mixture of on-grade and raised dock access.

ASSET SUMMARY		
Current book value		\$18.3m
Capitalisation rate		4.50%
GLA (sqm)		7,183
Site area (ha)		2.2
WALE (years)		2.0
Occupancy		100%
Industrial sub-sector		Transport Logistics
Site cover		33%
Zoning		Industrial 1
Year constructed/major refurbishment		2008
TENANCY SUMMARY	EXPIRY	AREA (SQM)
Silk Logistics	FY25	7,183
VALUATION SUMMARY		
Book value		\$18.3m
Most recent external valuation (100%)		\$40.0m
Valuation date		June 2022
Valuer		Colliers
Capitalisation rate (last external valuation)		4.25%



1 International Drive, Westmeadows


Location

Located on the first exit ramp on the Tullamarine Freeway from Melbourne Airport and provides unparalleled exposure to approximately 120,000 vehicles per day with its 425 metre frontage. The location delivers exceptional access to service Melbourne Airport's 350,000 annual tonnes of airfreight, creating demand from a series of high quality tenants.

Description

Cargo Park is a high quality, multi-tenanted industrial estate with an overall GLA of 25,800 sqm on a prime 5.6ha site. The estate recently benefitted from a \$7.1 million refurbishment programme and is considered the pre-eminent unit estate servicing the Melbourne airport precinct.

ASSET SUMMART		
Current book value		\$57.0m
Capitalisation rate		5.50%
GLA (sqm)		25,800
Site area (ha)		5.6
WALE (years)		2.7
Occupancy		94.1%
Industrial sub-sector		Transport Logistics
Site cover		46%
Zoning		Commercial 2
Year constructed/major refurbishment		2006
TENANCY SUMMARY	EXPIRY	AREA (SQM)
Australian Worldwide Logistics	FY27	3,060
Skyroad Logistics	FY25	2,220
VALUATION SUMMARY		
Book value		\$57.0m
Most recent external valuation		\$57.0m
Valuation date		December 2022
Valuer		JLL
Capitalisation rate (last external valuation)		5.50%



51-73 Lambeck Drive, Tullamarine

Location

Located within Melbourne Airport's industrial precinct with easy access to major freeways and convenient connectivity to the CBD, Port of Melbourne, established residential and growth corridors, and regional and interstate connections.

Description

This modern industrial facility incorporates a two-level office attached to a high clearance warehouse chamber, complemented by significant loading facilities and canopies.

ASSET SUMMARY		
Current book value		\$18.8m
Capitalisation rate		5.00%
GLA (sqm)		9,299
Site area (ha)		1.7
WALE (years)		3.3
Occupancy		100%
Industrial sub-sector		Transport Logistics
Site cover		55%
Zoning		Commercial 2
Year constructed/major refurbishment		~1999
TENANCY SUMMARY	EXPIRY	AREA (SQM)
Hellmann Worldwide Logistics	FY26	9,299
VALUATION SUMMARY		
Book value		\$18.8m
Most recent external valuation		\$17.5m
Valuation date		December 2021
Valuer		CBRE
Capitalisation rate (last external valuation)		4.75%



9 Fellowes Court, Tullamarine

Location

Tullamarine is an established industrial precinct, c.16km north west of Melbourne CBD and within close proximity to Melbourne Airport.

Description

The property consists of a clear-span, steel portal frame warehouse and a two-level office.

ASSET SUMMARY		
Current book value		\$7.0m
Capitalisation rate		5.00%
GLA (sqm)		4,072
Site area (ha)		0.8
WALE (years)		3.0
Occupancy		100%
Industrial sub-sector		Transport Logistics
Site cover		51%
Zoning		Industrial 1
Year constructed/major refurbishment		2002
TENANCY SUMMARY	EXPIRY	AREA (SQM)
McHugh & Eastwood	FY26	4,072
VALUATION SUMMARY		
Book value		\$7.0m
Most recent external valuation		\$6.7m
Valuation date		December 2021
Valuer		JLL
Capitalisation rate (last external valuation)		4.75%



110 Northcorp Boulevard, Broadmeadows

Location

Located 15km north of the Melbourne CBD and within a 20-minute drive east of Melbourne Airport. The 3.1ha site, in a tightly held and established industrial precinct, benefits from excellent access to major arterials including the Hume Highway, Western Ring Road and the Metropolitan Ring Road.

Description

The asset offers warehousing for manufacturing & storage and a corporate head office fitted out to a high standard. The property is fully sprinklered, features a 1,985sqm breezeway, has four raised loading docks and multiple on-grade doors. Developed in 2005, the facility underwent a substantial expansion and refurbishment in 2020.

ASSET SUMMART		
Current book value		\$42.0m
Capitalisation rate		4.25%
GLA (sqm)		15,375
Site area (ha)		3.1
WALE (years)		9.9
Occupancy		100%
Industrial sub-sector		Manufacturing
Site cover		50%
Zoning		Commercial 2
Year constructed/major refurbishment		2004/2020
TENANCY SUMMARY	EXPIRY	AREA (SQM)
Rollease Acmeda	FY33	15,375
VALUATION SUMMARY		
Book value		\$42.0m
Most recent external valuation		\$42.0m
Valuation date		December 2022
Valuer		Savills
Capitalisation rate (last external valuation)		4.25%



24-32 Stanley Drive, Somerton

Location

Somerton is a recently established industrial area, c.150m west of the Hume Highway intersection and 18km north of the Melbourne CBD.

Description

The property comprises a modern warehouse distribution facility with three substantial high clearance warehouses and associated office accommodation. The property has drive around truck access, including a large amount of undercover high area with cross docking.

AGGET GOMMANT		
Current book value		\$44.3m
Capitalisation rate		5.00%
GLA (sqm)		24,350
Site area (ha)		4.4
WALE (years)		0.8
Occupancy		100%
Industrial sub-sector		Manufacturing
Site cover		55%
Zoning		Industrial 1
Year constructed/major refurbishment		2006
TENANCY SUMMARY	EXPIRY	AREA (SQM)
Regent RV	FY24	14,251
ICS Industries	FY24	10,099
VALUATION SUMMARY		
Book value		\$44.3m
Most recent external valuation		\$44.3m
Valuation date		December 2022
Valuer		Cushman & Wakefield
Capitalisation rate (last external valuation)		5.00%



49 Temple Drive, Thomastown

Location

Thomastown is situated in a well-established industrial location, c.17km north of the Melbourne CBD. The property is on the same Title as CIP's property at 2 Keon Parade, providing an overall landholding of 10.6 hectares.

Description

The building comprises a modern, temperature controlled industrial warehouse with associated office space that has been recently refurbished. There is surplus land, which allows for future extension of some 2,400sqm.

710021 0011111111111		
Current book value		\$23.1m
Capitalisation rate		4.75%
GLA (sqm)		12,668
Site area (ha)		10.6
WALE (years)		3.9
Occupancy		100%
Industrial sub-sector		Manufacturing
Site cover		30%
Zoning		Industrial 1
Year constructed/major refurbishment		1990
TENANCY SUMMARY	EXPIRY	AREA (SQM)
Aidacare	FY27	7,198
Multi BevCo	FY26	5,471
VALUATION SUMMARY		
Book value		\$23.1m
Most recent external valuation		\$23.1m
Valuation date		December 2022
Valuer		Savills
Capitalisation rate (last external valuation)		4.75%



2 Keon Parade, Keon Park

Location

Located in a well-established industrial precinct, 17km north of the Melbourne CBD. The site is situated within close proximity to the Metropolitan Ring Road.

Description

The property was extended in 2016, adding a further 6,126sqm of warehouse and office space. The property is located on the same Title as CIP's property at 49 Temple Drive, Thomastown, providing an overall land holding of 10.6 hectares.

ASSET SUMMARY		
Current book value		\$38.7m
Capitalisation rate		4.50%
GLA (sqm)		19,251
Site area (ha)		10.6
WALE (years)		8.6
Occupancy		100%
Industrial sub-sector		Manufacturing
Site cover		46%
Zoning		Industrial 1
Year constructed/major refurbishment		1990/2016
TENANCY SUMMARY	EXPIRY	AREA (SQM)
Opal ANZ	FY32	19,251
VALUATION SUMMARY		
Book value		\$38.7m
Most recent external valuation		\$38.7m
Valuation date		December 2022
Valuer		Savills
Capitalisation rate (last external valuation)		4.50%



40 Scanlon Drive, Epping*

Location

Located in the established industrial market of Epping, c.20km north of the Melbourne CBD, within close proximity to the Hume Freeway and Melbourne Wholesale Fruit, Vegetable and Flower Market as well as access to Craigieburn Bypass via Cooper Street interchange.

Description

The facility comprises a high-clearance modern warehouse constructed in 2007. The asset offers 9,371 sqm of generic warehousing accessed via four on-grade roller doors, is fully sprinklered and provides a large concrete hardstand area.

ASSET SUMMARY		
Current book value		\$8.8m
Capitalisation rate		5.25%
GLA (sqm)		4,685
Site area (ha)		0.9
WALE (years)		3.1
Occupancy		100%
Industrial sub-sector		Distribution Centre
Site cover		52%
Zoning	Compreh	nensive Development Zone - Shedule 2
Year constructed/major refurbishment		2007
TENANCY SUMMARY	EXPIRY	AREA (SQM)
Grace Australia	FY26	2,033
Gruma	FY26	2,653
VALUATION SUMMARY		
Book value		\$8.8m
Most recent external valuation (100%)		\$17.0m
Valuation date		December 2021
Valuer	(Cushman & Wakefield
Capitalisation rate (last external valuation)		4.75%



90-118 Bolinda Road, Campbellfield

Location

Campbellfield is a well-established and tightly held industrial market in Melbourne's North. The well-connected infill location of the site provides excellent access to the Hume Highway and Western Ring Road providing connectivity in all directions.

Description

The brand new development, known as M80 Connect, will comprise five modern industrial units totalling c.45,000sqm of lettable area. The asset will offer 11.5m internal clearance, ESFR sprinklers and sustainability initiatives to achieve a Five Star Green Star target rating.



75-95 & 105 Corio Quay Road, North Geelong

Location

Located directly opposite the Geelong Port and within 10km of Avalon Airport.

Description

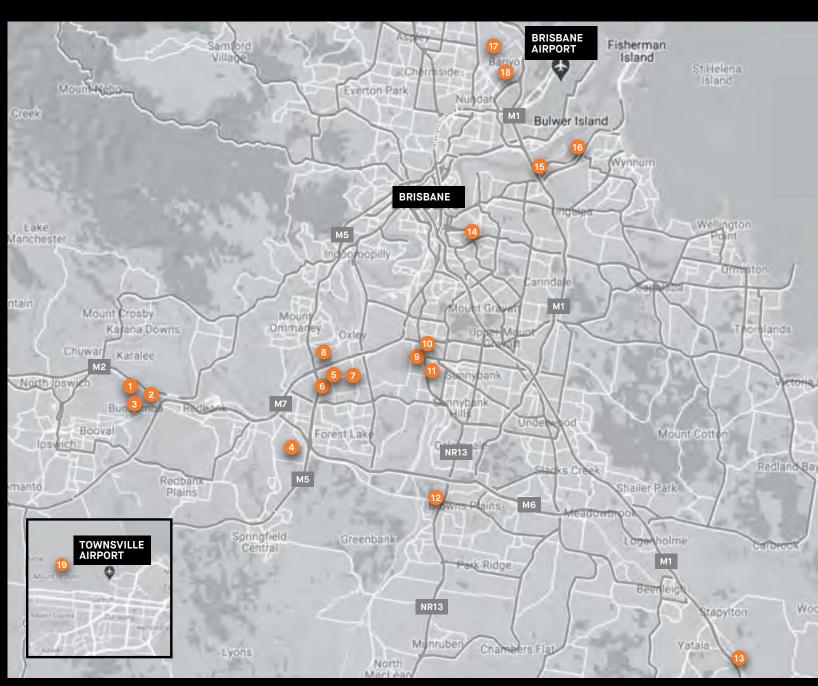
The property offers 21,301sqm on a 3.8ha site, consisting of two warehouses and office buildings. The warehouses offer clearance of up to 12.2m and are connected by a fully enclosed transit area. Building 1 offers an enclosed canopy with recessed docks and dock levellers. Building 2 offers on-grade roller shutters and provides transit, drive through loading areas.

ACCET COMMANT		
Current book value		\$36.0m
Capitalisation rate		5.50%
GLA (sqm)		21,302
Site area (ha)		3.8
WALE (years)		8.6
Occupancy		100%
Industrial sub-sector		Distribution Centre
Site cover		56%
Zoning		Industrial 2
Year constructed/major refurbishment		1992/2010
TENANCY SUMMARY	EXPIRY	AREA (SQM)
UG Manufacturing Co.	FY32	21,302
VALUATION SUMMARY		
Book value		\$36.0m
Most recent external valuation		\$36.0m
Valuation date		December 2021
Valuer		Colliers
Capitalisation rate (last external valuation)		5.00%



Queensland portfolio

- 1 22 Hawkins Crescent, Bundamba
- 2 1 Ashburn Road, Bundamba
- 3 42 Hoepner Road, Bundamba
- 4 33-37 & 43-45 Mica Street, Carole Park
- 5 616 Boundary Road, Richlands
- 6 680 Boundary Road, Richlands
- 7 24 West Link Place, Richlands
- 8 31 Gravel Pit Road, Darra
- 9 149 Kerry Street, Archerfield
- 10 55 Musgrave Road, Cooper Plains
- 11 5/243 Bradman STREET, Acacia Ridge
- 12 60-80 Southlink Street, Parkinson
- 13 1 Lahrs Road, Ormeau
- 14 35 Cambridge Street, Coorparoo
- 15 69 Rivergate Place, Murarrie
- 16 46 Gosport Street, Hemmant
- 17 46 Robinson Road East, Virginia
- 18 51 Depot Street, Banyo
- 19 21 Jay Street, Townsville







22 Hawkins Crescent, Bundamba

Location

Situated approximately 33km south west of the Brisbane CBD, on the junction of three major highways, offering exceptional access to the Port of Brisbane, the CBD and interstate. The property is in close proximity to CIP's property at 1 Ashburn Road and 42 Hoepner Road, Bundamba.

Description

The building has a 10m internal clearance and is 100% temperature controlled. There is 1,487sqm of office accommodation and 210 car spaces onsite. It was completed in 2009.

ASSET SUMMARY		
Current book value		\$53.5m
Capitalisation rate		5.00%
GLA (sqm)		18,956
Site area (ha)		3.8
WALE (years)		1.9
Occupancy		100%
Industrial sub-sector		Distribution Centre
Site cover		50%
Zoning		Low impact business and industry
Year constructed/major refurbishment		2009
TENANCY SUMMARY	EXPIRY	AREA (SQM)
API	FY25	18,956
VALUATION SUMMARY		
Book value		\$53.5m
Most recent external valuation		\$56.2m
Valuation date		December 2021
Valuer		Savills
Capitalisation rate (last external valuation)		4.63%



1 Ashburn Road, Bundamba*

Location

Situated approximately 33km south west of the Brisbane CBD, on the junction of three major highways, offering exceptional access to the Port of Brisbane, the CBD and interstate. The property is in close proximity to CIP's API facility at 22 Hawkins Crescent and 42 Hoepner Road, Bundamba.

Description

The property is The Reject Shop's state distribution facility and comprises a total building area of 26,628sqm. The facility incorporates drive around truck access, 140 car spaces and trailer parking. It was completed in 2010.

ACCET COMMAN		
Current book value		\$26.7m
Capitalisation rate		5.00%
GLA (sqm)		13,314
Site area (ha)		2.6
WALE (years)		2.1
Occupancy		100%
Industrial sub-sector		Distribution Centre
Site cover		52%
Zoning		Regional Business & Industry
Year constructed/major refurbishment		2010
TENANCY SUMMARY	EXPIRY	AREA (SQM)
The Reject Shop	FY25	13,314
VALUATION SUMMARY		
Book value		\$26.7m
Most recent external valuation (100%)		\$59.2m
Valuation date		June 2022
Valuer		Savills
Capitalisation rate (last external valuation)		4.50%



42 Hoepner Road, Bundamba*

Location

Located in the Citiswich Business Park, the 2.4ha site has direct access to the Warrego Highway from the north and Brisbane Road from the south. It is strategically positioned near the junction of the Ipswich Motorway and Cunningham Highway. It provides excellent connectivity to Brisbane's major commuter and freight corridors.

Description

The development was completed in June 2021 and provides 10,244sqm of modern office and warehouse accommodation. The project incorporated several sustainability initiatives and is one of Australia's first Five-Star Green Star Design & As Built Certified industrial building under the Green Building Council Australia's new rating guidelines v1.3.

ACCET COMMANT		
Current book value		\$11.2m
Capitalisation rate		5.00%
GLA (sqm)		5,001
Site area (ha)		1.2
WALE (years)		4.3
Occupancy		100%
Industrial sub-sector		Distribution Centre
Site cover		42%
Zoning		Regional Business & Industry
Year constructed/major refurbishment		June 2021
TENANCY SUMMARY	EXPIRY	AREA (SQM)
Jaycar Electronics	FY27	2,468
Australia Post	FY27	2,533
VALUATION SUMMARY		
Book value		\$11.2m
Most recent external valuation (100%)		\$24.3m
Valuation date		June 2022
Valuer		M3
Capitalisation rate (last external valuation)		4.75%



33-37 & 43-45 Mica Street, Carole Park

Location

Located in Carole Park, near the junction of the Ipswich and Logan motorways, c.25km south west of the Brisbane CBD. The property adjoins the CIP carpark at 43-45 Mica Street, Carole Park.

Description

The property comprises a food production facility with ancillary office accommodation. The original building was constructed in 1982 with significant expansion works undertaken in 2005.

ASSET SUMMARY		
Current book value		\$41.6m
Capitalisation rate		5.25%
GLA (sqm)		18,213
Site area (ha)		2.7
WALE (years)		6.7
Occupancy		100%
Industrial sub-sector		Manufacturing
Site cover		67%
Zoning		RB04L - Regional Business & Industry
Year constructed/major refurbishment		1982/2005
TENANCY SUMMARY	EXPIRY	AREA (SQM)
Greens Biscuits	FY30	18,213
VALUATION SUMMARY		
Book value		\$41.6m
Most recent external valuation		\$41.6m
Valuation date		June 2022
Valuer		CBRE
Capitalisation rate (last external valuation)		5.00%



616 Boundary Road, Richlands

Location

The 13,763sqm warehouse facility is located in the prime Richlands market with surrounding occupiers including Coca-Cola and Target. It is in close proximity to the CIP-owned 680 Boundary Road and 24 West Link Place, Richlands.

Description

The property includes a functional office and warehouse facility and extensive awning. Access is provided by a combination of sunken docks and 19 on-grade roller doors spread across three frontages. The 3.1ha site has dual street frontages.

Current book value	\$22.9m
Capitalisation rate	5.75%
GLA (sqm)	12,549
Site area (ha)	3.1
WALE (years)	n.a
Occupancy	n.a
Industrial sub-sector	Transport Logistics
Site cover	40%
Zoning	General Industry B
Year constructed/major refurbishment	1972
VALUATION SUMMARY	
Book value	\$22.9m
Most recent external valuation	\$23.0m
Valuation date	December 2021
Valuer	JLL
Capitalisation rate (last external valuation)	5.50%



680 Boundary Road, Richlands

Location

Located within the well-established Richlands industrial market, 13 kilometres southwest of the Brisbane CBD. Neighbouring occupiers include Target, Coca-Cola and Toll. It is in close proximity to CIP owned 616 Boundary Road and 24 West Link Place, Richlands.

Description

The property is a high-quality logistics facility offering 12,732sqm on a 2.2ha site. The warehouse has a minimum clearance of nine metres and is serviced by a fully reticulated ESFR sprinkler system. Loading is provided by a combination of four recessed docks and an additional 10 roller doors. The property benefits from a drive around configuration capable of servicing B-Doubles.

AGGET GOMMART		
Current book value		\$31.0m
Capitalisation rate		5.25%
GLA (sqm)		12,732
Site area (ha)		2.2
WALE (years)		2.3
Occupancy		100%
Industrial sub-sector		Distribution Centre
Site cover		58%
Zoning		General Industry B
Year constructed/major refurbishment		2008
TENANCY SUMMARY	EXPIRY	AREA (SQM)
Independent Liquor Group	FY26	9,225
M3 Logistics	FY24	3,507
VALUATION SUMMARY		
Book value		\$31.0m
Most recent external valuation		\$29.6m
Valuation date		June 2022
Valuer		CBRE
Capitalisation rate (last external valuation)		5.00%



24 West Link Place, Richlands

Location

Richlands is 13km southwest of the Brisbane CBD. The property adjoins the CIP 680 Boundary Road asset and is in close proximity to the Trust's 616 Boundary Road asset.

Description

The property provides a freestanding modern office and warehouse facility, large hardstand and a low site coverage. It comprises 5,061sqm warehouse accessed via seven container height roller shutters and offers a minimum internal clearance of nine meters. The warehouse is fitted with a sprinkler system and has been designed to cater for gantry cranes.

ASSET SLIMMARY

ASSET SUMMARY		
Current book value		\$10.8m
Capitalisation rate		5.25%
GLA (sqm)		5,061
Site area (ha)		1.3
WALE (years)		2.5
Occupancy		100%
Industrial sub-sector		Transport Logistics
Site cover		39%
Zoning		General Industry A
Year constructed/major refurbishment		2007
TENANCY SUMMARY	EXPIRY	AREA (SQM)
Spectrum Transport	FY25	5,061
VALUATION SUMMARY		
Book value		\$10.8m
Most recent external valuation		\$10.7m
Valuation date		December 2021
Valuer		M3
Capitalisation rate (last external valuation)		5.00%



149 Kerry Street, Archerfield

Location

The Archerfield Industrial precinct is c.13km south of the Brisbane CBD. The precinct is at the junction of Ipswich, Beaudesert and Granard Roads all of which are major southside arterial roads.

Description

The property is a large manufacturing and storage facility with an attached single-level office building, several demountable buildings, a workshop and large hardstand and truck manoeuvring areas. The main facility was purpose built for Bluescope Steel. It has a low site coverage ratio of 31%, offering flexibility to accommodate current and future tenant requirements.

AGGET GOMMANT		
Current book value		\$38.8m
Capitalisation rate		5.00%
GLA (sqm)		13,774
Site area (ha)		4.4
WALE (years)		2.1
Occupancy		100%
Industrial sub-sector		Manufacturing
Site cover		31%
Zoning		General Industry A
Year constructed/major refurbishment		1991
TENANCY SUMMARY	EXPIRY	AREA (SQM)
Bluescope Steel	FY25	13,774
VALUATION SUMMARY		
Book value		\$38.8m
Most recent external valuation		\$38.8m
Valuation date		December 2022
Valuer		JLL
Capitalisation rate (last external valuation)		5.00%



55 Musgrave Road, Cooper Plains

Location

The asset is located in a well established infill industrial market, approximately 11km south of the Brisbane CBD and provides excellent access to the Ipswich Motorway which is approximately 2km to the west of the site. The site is located in close proximity to the Acacia Ridge Rail Terminal providing excellent shipping container logistics from the Port of Brisbane.

Description

The property is a modern industrial complex constructed in 2007 and extended in 2019 which has been divided into four tenancies. The asset has been developed to a high standard with 10 metre internal clearance and if fully sprinklered with an ESFR system. The low site cover provides excellent truck reticulation and extensive hardstand.

ACCET COMMAN		
Current book value		\$22.3m
Capitalisation rate		5.50%
GLA (sqm)		10,962
Site area (ha)		2.9
WALE (years)		2.6
Occupancy		100%
Industrial sub-sector		Transport Logistics
Site cover		38%
Zoning		IN3 - General Industry C
Year constructed/major refurbishment		2007/2019
TENANCY SUMMARY	EXPIRY	AREA (SQM)
Mardo Australia	FY26	5,116
Region Peak	FY25	3,324
VALUATION SUMMARY		
Book value		\$22.3m
Most recent external valuation		\$22.3m
Valuation date		December 2022
Valuer		Savills
Capitalisation rate (last external valuation)		5.50%



5/243 Bradman Street, Acacia Ridge

Location

The asset is located in the well-established infill industrial market of Acacia Ridge, approximately 13km south of the Brisbane CBD and provides excellent access to the Ipswich Motorway which is approximately 5km to the west of the site. The site is located in close proximity to the Acacia Ridge Rail Terminal providing excellent shipping container logistics from the Port of Brisbane.

Description

The property is a modern industrial facility with improvement works undertaken in 2019. The asset has been developed to a high standard with high internal clearance and is fully sprinklered with an ESFR system. The low site cover provides excellent truck reticulation, extensive hardstand, undercover awning for all weather loading and ample parking space. The modern two level office component is well presented with staff amenities.

ACCET COMMANT		
Current book value		\$26.6m
Capitalisation rate		4.50%
GLA (sqm)		9,901
Site area (ha)		1.8
WALE (years)		6.8
Occupancy		100%
Industrial sub-sector		Distribution Centre
Site cover		55%
Zoning		General Industry B
Year constructed/major refurbishment		c.1990/2019
TENANCY SUMMARY	EXPIRY	AREA (SQM)
Lincon Sentry Group	FY30	9,901
VALUATION SUMMARY		
Book value		\$26.6m
Most recent external valuation		\$26.6m
Valuation date		June 2022
Valuer		CBRE
Capitalisation rate (last external valuation)		4.25%



60-80 Southlink Street, Parkinson

Location

Part of the Southlink Business Park, 21km south of the Brisbane CBD, providing good connectivity to the western suburbs, Port of Brisbane and Brisbane Airport via the Logan Motorway.

Description

The high-quality refrigerated distribution centre provides a freezer facility that can operate at -25 degrees celsius as well as cross dock loading and an administration office. There is potential for further valueadd development to expand operations to meet future demand.

ASSET SUMMART		
Current book value		\$59.7m
Capitalisation rate		4.50%
GLA (sqm)		8,430
Site area (ha)		3.1
WALE (years)		3.9
Occupancy		100%
Industrial sub-sector		Cold Storage
Site cover		27%
Zoning		Low Impact Industry
Year constructed/major refurbishment		2011
TENANCY SUMMARY	EXPIRY	AREA (SQM)
RL Sublessor	FY27	8,430
VALUATION SUMMARY		
Book value		\$59.7m
Most recent external valuation		\$59.7m
Valuation date		June 2022
Valuer		CBRE
Capitalisation rate (last external valuation)		4.38%



1 Lahrs Road, Ormeau

Location

The 2.1ha site is strategically located within the Yatala Enterprise Area with direct access to the M1 motorway, equidistant between Brisbane and the Gold Coast.

Description

Built in 2015, the high specification property includes high bay cold storage warehousing with ability to operate the main chamber at -22 degrees celsius and smaller blast chamber at -28 degrees celsius, which appeals to a broad range of cold store users. The internal layout of the main freezer is generic, providing flexibility to be operated as a mix of freezers and chillers.

ASSET SLIMMARY

ASSET SUMMARY		
Current book value		\$55.0m
Capitalisation rate		4.50%
GLA (sqm)		9,544
Site area (ha)		2.0
WALE (years)		4.2
Occupancy		100%
Industrial sub-sector		Cold Storage
Site cover		48%
Zoning		Low Impact Industry
Year constructed/major refurbishment		2015
TENANCY SUMMARY	EXPIRY	AREA (SQM)
Seabest	FY27	9,544
VALUATION SUMMARY		
Book value		\$55.0m
Most recent external valuation		\$55.0m
Valuation date		December 2022
Valuer		Savills
Capitalisation rate (last external valuation)		4.50%



35 Cambridge Street, Coorparoo

Location

Coorparoo is $3 \, \text{km}$ south of the Brisbane CBD in a key in-fill market, close to rail and major arterials.

Description

The property comprises a three-level warehouse space and office accommodation with ample power supply and full drive around truck access. The current tenant uses the property for 3D modelling, onsite tooling and manufacturing of louvre window technology. There is potential for value-add development during the medium to long-term, to leverage suitability for last-mile users.

	\$15.5m
	5.25%
	5,902
	0.9
	5.5
	100%
	Manufacturing
	63%
	Low Impact Industrial
	2011
EXPIRY	AREA (SQM)
FY28	5,902
	\$15.5m
	\$15.5m
	December 2021
	JLL
	5.00%



69 Rivergate Place, Murarrie

Location

The Australia Trade Coast suburb of Murarrie is c.8km east of the Brisbane CBD. Yamaha Centre is situated on the western side of Rivergate Place, which is readily accessible to the Gateway and Port of Brisbane Motorways.

Description

The property comprises a modern office and warehouse facility, which was constructed in 2008. The site is utilised as Yamaha Motor Australia's head office and nationwide training facility.

	\$34.0m
	5.25%
	11,353
	1.5
	0.4
	100%
	Distribution Centre
	75%
	General Industry C
	2008
EXPIRY	AREA (SQM)
FY23	11,353
	\$34.0m
	\$36.0m
	December 2021
	Savills



46 Gosport Street, Hemmant

Location

The asset is highly connected to major infrastructure, in the prime Port of Brisbane precinct, 10km from the Brisbane Airport and c.15km northeast of the Brisbane CBD.

Description

The 12,578sqm building is on a 4.8ha site, providing a low site cover ratio of 26%, with opportunities for future expansion. The warehouse was purpose-built for the storage and distribution of steel related products and as such would suit a variety of uses which require either high bay warehousing, or importantly, overhead gantry crane coverage.

7.0021 001		
Current book value		\$32.2m
Capitalisation rate		5.25%
GLA (sqm)		12,578
Site area (ha)		4.8
WALE (years)		2.7
Occupancy		100%
Industrial sub-sector		Manufacturing
Site cover		26%
Zoning		General Industry C
Year constructed/major refurbishment		2020
TENANCY SUMMARY	EXPIRY	AREA (SQM)
Vuly Trampolines	FY24	5,465
Australian Steel Company	FY28	5,286
VALUATION SUMMARY		
Book value		\$32.2m
Most recent external valuation		\$32.2m
Valuation date		June 2022
Valuer		M3
Capitalisation rate (last external valuation)		5.00%



46 Robinson Road, East Virginia

Location

Located in the Northside Industrial market of Virginia in Brisbane's north, which provides excellent connectivity to the Gateway and Southern Cross Motorway as well as close proximity to Brisbane Airport and Port of Brisbane. As a key industrial market in Brisbane, the location has attracted occupiers include Bunnings, Iron Mountain and Linfox.

Description

The high-quality 44,785sqm asset is a modern, purpose-built manufacturing facility with warehouse and office improvements, multi-level car park, driveways and vehicle manoeuvring areas. A strategic asset for Arnott's as it is the only site capable of producing a number of iconic varieties, providing overflow and redundancy for key brands.

7.00=1.00		
Current book value		\$290.0m
Capitalisation rate		4.25%
GLA (sqm)		44,785
Site area (ha)		7.2
WALE (years)		27.0
Occupancy		100%
Industrial sub-sector		Manufacturimg
Site cover		62%
Zoning		General Industry C
Year constructed/major refurbishment		1976
TENANCY SUMMARY	EXPIRY	AREA (SQM)
Arnott's	FY50	44,785
VALUATION SUMMARY		
Book value		\$290.0m
Most recent external valuation		\$290.0m
Valuation date		December 2022
Valuer		Savills
Capitalisation rate (last external valuation)		4.25%



51 Depot Street, Banyo

Location

The asset is located in Brisbane's Trade industrial region in the established and tightly held industrial suburb of Banyo and provides excellent access to the Pacific Motorway / Southern Way, Sangate and NudgeeRoads. Banyo is popular with industrial occupiers due to its close proximity to the Brisbane CBD (10km), Brisbane Airport (3km) and the Port of Brisbane (8km).

Description

The property was constructed in 2011 and comprises 640sqm of office accommodation and 3,497sqm of cold storage warehousing. The property is fully sprinklered and features on grade roller doors and air locked loading docks.

Current book value		\$21.8m
Capitalisation rate		4.50%
GLA (sqm)		4,099
Site area (ha)		0.6
WALE (years)		11.0
Occupancy		100%
Industrial sub-sector		Cold Storage
Site cover		68%
Zoning		Industry (general inustry B)
Year constructed/major refurbishment		2011
TENANCY SUMMARY	EXPIRY	AREA (SQM)
Metagenics	FY34	4,099
VALUATION SUMMARY		
Book value	'	\$21.8m
Most recent external valuation		\$21.8m
Valuation date		June 2022
Valuer		M3
Capitalisation rate (last external valuation)		4.25%



31 Gravel Pit Road, Darra

Location

The property is located 14km south of the Brisbane CBD in the tightly held Brisbane southside industrial precinct with excellent connectivity to the Centenary Highway and the Ipswich Motorway.

Description

The 2.2ha site offers a 9,084 sqm distribution centre and a modern corporate office, fully sprinklered high clearance warehousing, ample yard circulation space and secure underground car parking. The location, size and generic nature of the facility is expected to generate leasing interest from a wide range of users.

AGGET GOMMART		
Current book value		\$19.1m
Capitalisation rate		5.00%
GLA (sqm)		9,089
Site area (ha)		2.2
WALE (years)		4.4
Occupancy		100%
Industrial sub-sector		Distribution Centre
Site cover		41%
Zoning		Industry (general industry B)
Year constructed/major refurbishment		2002
TENANCY SUMMARY	EXPIRY	AREA (SQM)
Pushy's	FY27	9,089
VALUATION SUMMARY		
Book value		\$19.1m
Most recent external valuation		\$19.1m
Valuation date		June 2022
Valuer		Savills
Capitalisation rate (last external valuation)		4.75%



21 Jay Street, Townsville

Location

The Webb Industrial Estate in Mount St John is approximately 11km west of the Townsville CBD and in close proximity to the Townsville Airport.

Description

Constructed in 2005, the property consists of a modern freestanding cold storage facility, on a large 2.9 hectare site. The warehouse is accessed via five docks, incorporating rapid rise roller shutter doors and a finger dock. The site also provides single level office accommodation. The property completed a six-month expansion in May 2020, doubling its size and adding cold storage amenities. It is fully leased to sole tenant, Woolworths, until 2032.

ASSET SLIMMARY

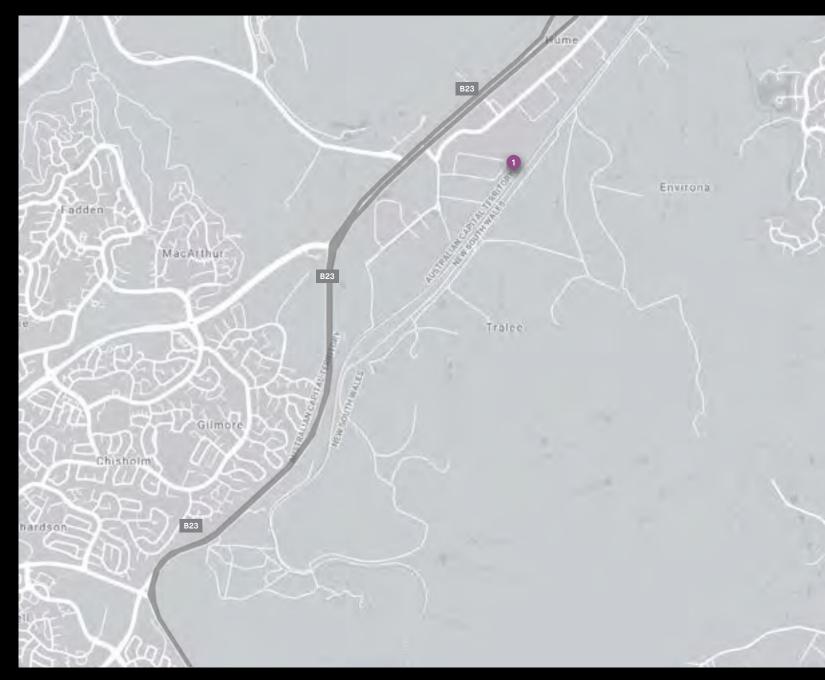
ASSET SUMMARY		
Current book value		\$35.0m
Capitalisation rate		5.75%
GLA (sqm)		10,291
Site area (ha)		2.9
WALE (years)		9.4
Occupancy		100%
Industrial sub-sector		Distribution Centre
Site cover		35%
Zoning		Medium Impact
		Industry
Year constructed/major		2005/2020
refurbishment		
TENANCY SUMMARY	EXPIRY	AREA (SQM)
Woolworths	FY32	10,291
VALUATION SUMMARY		
Book value		\$35.0m
Most recent external valuation		\$36.4m
Valuation date		December 2021
Valuer		CBRE
Capitalisation rate (last external valuation)		5.00%



86 | Centuria Industrial REIT - Property Compendium HY23 NSW VIC QLD ACT WA SA

Australian Capital Territory portfolio

54 Sawmill Circuit, Hume





54 Sawmill Circuit, Hume

Location

Located in the industrial precinct of Hume, providing easy access to the Monaro Highway and in close proximity to the Canberra CBD.

Description

Completed in 2010, the property is a warehouse and document storage facility and provides internal clearance of 11m. The property comprises c.8,000sqm of warehouse and 689sqm of office.

ASSET SLIMMARY

ASSET SUMMARY		
Current book value		\$24.2m
Capitalisation rate		5.00%
GLA (sqm)		8,689
Site area (ha)		1.8
WALE (years)		4.5
Occupancy		100%
Industrial sub-sector		Transport Logistics
Site cover		48%
Zoning		IZ1 - General Industrial
Year constructed/major refurbishment		2010
TENANCY SUMMARY	EXPIRY	AREA (SQM)
Grace Group	FY27	8,689
VALUATION SUMMARY		
Book value		\$24.2m
Most recent external valuation		\$24.2m
Valuation date		December 2021
Valuer		Colliers
Capitalisation rate (last external valuation)		4.75%



Western Australia portfolio

- 1 310 Spearwood Avenue, Bibra Lake
- 2 Lot 14 Sudlow Road, Bibra Lake
- 3 23 Selkis Road, Bibra Lake
- 4 16-18 Baile Road, Canning Vale
- 5 204-208 Bannister Road, Canning Vale
- 6 92 Robinson Avenue, Belmont
- 7 103 Stirling Cres & 155 Lakes Road, Hazelmere
- 8 48-54 Kewdale Road, Welshpool





310 Spearwood Avenue, Bibra Lake

Location

Located within the established Bibra Lake Industrial Area, c.17km south of the Perth CBD. The property adjoins the CIP asset at Lot 14 Sudlow Road, Bibra Lake.

Description

The property comprises four warehouses with varying 7.5 and 9.5m internal clearances. The site has drive around and through truck access, and three street frontages.

ASSET SUMMART		
Current book value		\$76.5m
Capitalisation rate		6.00%
GLA (sqm)		59,565
Site area (ha)		12.0
WALE (years)		3.2
Occupancy		100%
Industrial sub-sector		Distribution Centre
Site cover		50%
Zoning		Industrial
Year constructed/major refurbishment		1990
TENANCY SUMMARY	EXPIRY	AREA (SQM)
AWH Pty Ltd	FY26	50,050
VALUATION SUMMARY		
Book value		\$76.5m
Most recent external valuation		\$76.5m
Valuation date		December 2022
Valuer		JLL
Capitalisation rate (last external valuation)		6.00%



Lot 14 Sudlow Road, Bibra Lake

Location

Located within the southern industrial precinct of Bibra Lake, adjoining an existing asset, 310 Spearwood Avenue and is in close proximity to CIP's 23 Selkis Road, Bibra Lake.

Description

Comprising a single warehouse, 100% occupied by the Australian Wool Handler's Association (AWH). The low site coverage of 43% could provide future development potential.

ACCET COMMAN		
Current book value		\$45.2m
Capitalisation rate		6.00%
GLA (sqm)		39,485
Site area (ha)		9.1
WALE (years)		2.6
Occupancy		100%
Industrial sub-sector		Distribution Centre
Site cover		43%
Zoning		Industrial
Year constructed/major refurbishment		1970
TENANCY SUMMARY	EXPIRY	AREA (SQM)
AWH Pty Ltd	FY26	39,485
VALUATION SUMMARY		
Book value		\$45.2m
Most recent external valuation		\$45.0m
Valuation date		June 2022
Valuer		JLL
Capitalisation rate (last external valuation)		5.75%



23 Selkis Road, Bibra Lake

Location

Located within the established Bibra Lake Industrial Area, 17km south of the Perth CBD. The property is in close proximity to the Trust's assets at 310 Speerwood Avenue and Lot 14 Sudlow Road.

Description

The property was constructed in 1993 and further extensions were completed in 2008. The warehouse benefits from a combination of clearances ranging 10 to 12m.

ASSET SUMMART		
Current book value		\$31.1m
Capitalisation rate		5.25%
GLA (sqm)		19,173
Site area (ha)		4.0
WALE (years)		9.5
Occupancy		100%
Industrial sub-sector		Manufacturing
Site cover		48%
Zoning		Industrial
Year constructed/major refurbishment		1993/2008
TENANCY SUMMARY	EXPIRY	AREA (SQM)
Opal ANZ	FY32	19,173
VALUATION SUMMARY		
Book value		\$31.1m
Most recent external valuation		\$30.3m
Valuation date		June 2022
Valuer		JLL
Capitalisation rate (last external valuation)		5.00%



16-18 Baile Road, Canning Vale

Location

A prominent location in one of Perth's most established industrial precincts. It is in close proximity to Bannister Road. Canning Vale is regarded as one of Perth's prime industrial locations due to proximity to the CBD, Airport and Fremantle Port.

Description

The property is a 11,048sqm, modern, high-quality office and warehouse facility on a two-hectare site. The warehouse provides full height tilt panel and metal clad elevations with an insulated metal clad roof. The minimum truss height of this facility is 10m.

710021 001111111111		
Current book value		\$22.3m
Capitalisation rate		5.50%
GLA (sqm)		11,048
Site area (ha)		2.0
WALE (years)		0.7
Occupancy		100%
Industrial sub-sector		Transport Logistics
Site cover		55%
Zoning		IN1 - General Industrial
Year constructed/major refurbishment		2013
TENANCY SUMMARY	EXPIRY	AREA (SQM)
DHL	FY24	11,048
VALUATION SUMMARY		
Book value		\$22.3m
Most recent external valuation		\$22.3m
Valuation date		December 2021
Valuer		Knight Frank
Capitalisation rate (last external valuation)		5.25%



204-208 Bannister Road, Canning Vale

Location

A prominent location in one of Perth's most established industrial precincts. Canning Vale is regarded as one of Perth's prime industrial locations due to proximity to the CBD, Airport and Fremantle Port.

Description

The development will deliver approximately 12,300sqm of modern sustainable industrial product with a 5 star Green Star target rating.



92 Robinson Avenue, Belmont

Location

An established industrial precinct situated between Perth CBD and Perth Airport, providing good access to arterial routes including the Great Eastern Highway.

Description

Fully occupied by Toll Holdings, the property comprises a fit-for-purpose warehouse and office accommodation. The office component provides flexibility to be configured for the subdivision and accommodation of multiple tenants. The property was developed in 1990 and completely refurbished in 2013 including extension and replacement of the office, amenity areas upgrades, addition of loading canopies and installation of sprinkler systems.

710021 001111111111		
Current book value		\$13.8m
Capitalisation rate		6.00%
GLA (sqm)		7,019
Site area (ha)		1.0
WALE (years)		1.5
Occupancy		100%
Industrial sub-sector		Transport Logistics
Site cover		70%
Zoning		Industrial
Year constructed/major refurbishment		1990/2013
TENANCY SUMMARY	EXPIRY	AREA (SQM)
Toll Transport	FY24	7,019
VALUATION SUMMARY		
Book value		\$13.8m
Most recent external valuation		\$13.8m
Valuation date		December 2022
Valuer		Savills
Capitalisation rate (last external valuation)		6.00%



103 Stirling Crescent & 155 Lakes Road, Hazelmere

Location

Located in close proximity to key infrastructure including the Perth Airport and adjacent to the intersection of the Great Eastern Highway bypass and Roe Highway, providing unique road and train access.

Description

A high-quality Perth metropolitan asset occupying a site area of six hectares across two freehold titles with a low site coverage ratio of 17%.

ASSET SLIMMARY

	\$32.2m
	5.66
	9,970
	6.0
	4.7
	100%
	Manufacturing
	17%
	Industrial
	2005/2009
EXPIRY	AREA (SQM)
FY28	6,588
FY26	3,382
	\$32.2m
	\$32.1m
	June 2022
	CBRE
	5.63%
	FY28



48-54 Kewdale Road, Welshpool

Location

Welshpool is widely considered to be one of Perth's premier industrial suburbs. The Property occupies a high-profile position with significant frontage (300m) on Kewdale Road and is in close proximity to Perth Airport, Kewdale Intermodal terminal and major arterial roads.

Description

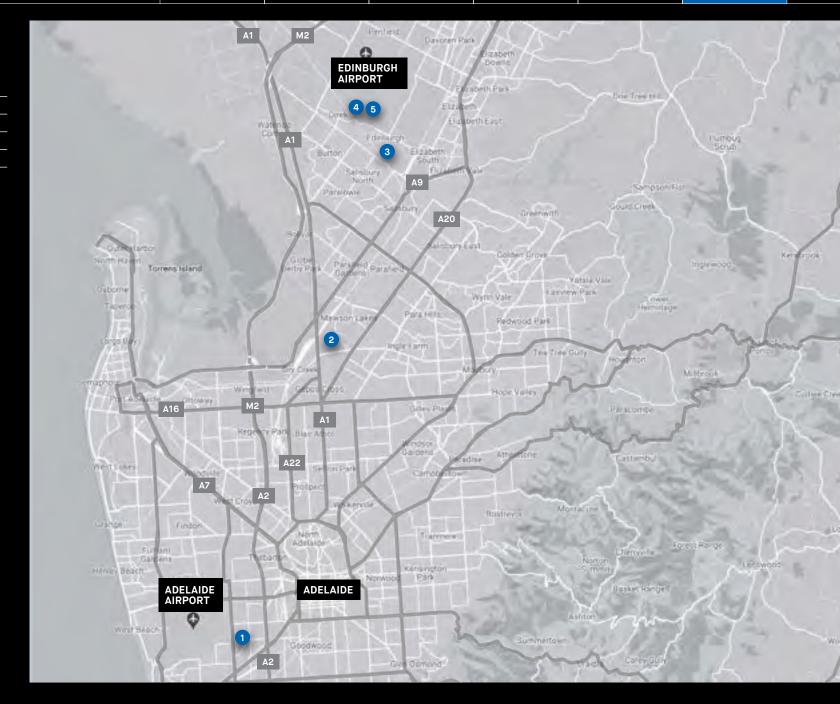
The property comprises 19,004sqm of net lettable area and sits on a high-profile corner site. The property consists of multiple functional buildings and features nine separate tenancies of various sizes, providing a diverse range of income streams from major local, national and multi-national tenant customers.

ASSET SOMMART		
Current book value		\$37.8m
Capitalisation rate		6.00%
GLA (sqm)		20,399
Site area (ha)		3.9
WALE (years)		1.6
Occupancy		77.7%
Industrial sub-sector		Distribution Centre
Site cover		52%
Zoning		General Industry
Year constructed/major refurbishment		1980/2008
TENANCY SUMMARY	EXPIRY	AREA (SQM)
Ames Australia	FY24	6,441
Toyota Material Holding	FY26	4,977
VALUATION SUMMARY		
Book value		\$37.8m
Most recent external valuation		\$37.8m
Valuation date		December 2022
Valuer		CBRE
Capitalisation rate (last external valuation)		6.00%



South Australia portfolio

- 1 23-41 Galway Avenue, Marleston
- 2 27-30 Sharp Court, Cavan
- 3 32-54 Kaurna Avenue, Edinburgh
- 4 9-13 Caribou Drive, Direk
- 5 15-19 Caribou drive, Direk





23-41 Galway Avenue, Marleston

Location

The property is located in the infill market of Marleston, which provides immediate access to the A2 and A6 motorways and Anzac Highway, and is between the Adelaide CBD and the Airport in Adelaide's west.

Description

Occupying a full block with four street frontages, the asset has extensive factory, workshop, administration area, staff canteen, storage and silo housing, and provides unique product line capability for Arnott's.

ASSET SLIMMADY

ASSET SUMMARY		
Current book value		\$40.5m
Capitalisation rate		4.88%
GLA (sqm)		23,695
Site area (ha)		4.1
WALE (years)		9.0
Occupancy		100%
Industrial sub-sector		Manufacturing
Site cover		58%
Zoning		Industry
Year constructed/major refurbishment		1992
TENANCY SUMMARY	EXPIRY	AREA (SQM)
Arnott's	FY32	23,695
VALUATION SUMMARY		
Book value		\$40.5m
Most recent external valuation		\$40.5m
Valuation date		December 2022
Valuer		JLL
Capitalisation rate (last external valuation)		4.88%



27-30 Sharp Court, Cavan

Location

Located in the well-established infill industrial market of Cavan, approximately 10km North of the Adelaide CBD. The site provides excellent access to Port Wakefield Road which is approximately a kilometre west of the site and provides a direct link to Adelaide CBD and also to Port River Expressway allowing access to shipping logistics at Port Adelaide.

Description

The property is a modern industrial facility built in 2009. The asset has been developed to a high standard with high internal clearance and is fully sprinklered with an ESFR system. The site provides excellent truck reticulation, extensive hardstand, undercover awning for all weather loading and ample parking space.

ASSET SUMMARY		
Current book value		\$23.3m
Capitalisation rate		4.25%
GLA (sqm)		8,232
Site area (ha)		2.0
WALE (years)		4.8
Occupancy		100%
Industrial sub-sector		Distribution Centre
Site cover		41%
Zoning		Strategic Employment Zone
Year constructed/major refurbishment		2009
TENANCY SUMMARY	EXPIRY	AREA (SQM)
Amazon	FY27	4,074
By Design Group	FY29	4,158
VALUATION SUMMARY		
Book value		\$23.3m
Most recent external valuation		\$23.3m
Valuation date		June 2022
Valuer		Knight Frank
Capitalisation rate (last external valuation)		4.25%



32-54 Kaurna Avenue, Edinburgh

Location

The industrial precinct of Edinburgh is approximately 21km north of Adelaide, providing accessibility to all major transport corridors including Salisbury Highway, Port Wakefield Road, the Northern Expressway and the new Northern Connector, which is currently under construction. Other major occupiers within the precinct include Coles, Inghams, BAE systems, Ceva Logistics and Carlton & United Breweries.

Description

The high-quality 13,007sqm asset was constructed in 2013 and occupies a 6.5ha site, providing expansive hardstand areas and a low site cover of 20%.

ASSET SUMMART		
Current book value		\$25.0m
Capitalisation rate		5.00%
GLA (sqm)		12,870
Site area (ha)		6.5
WALE (years)		9.0
Occupancy		100%
Industrial sub-sector		Manufacturing
Site cover		20%
Zoning		Urban Zone
		Employment
Year constructed/major refurbishment		2013
TENANCY SUMMARY	EXPIRY	AREA (SQM)
Mine Tech Engineering	FY32	12,870
VALUATION SUMMARY		
Book value		\$25.0m
Most recent external valuation		\$25.0m
Valuation date		December 2022
Valuer		CBRE
Capitalisation rate (last external valuation)		5.00%



9-13 Caribou Drive, Direk

Location

Located 25km north of Adelaide and 3km from the Northern expressway.

Description

Completed in 2009, the building comprises 7,027sqm of warehouse with 9.65m internal clearance. The property also incorporates 5,900sqm of driveway and hardstand.

7.002.1 001		
Current book value		\$12.7m
Capitalisation rate		5.50%
GLA (sqm)		7,027
Site area (ha)		1.7
WALE (years)		2.0
Occupancy		100%
Industrial sub-sector		Distribution Centre
Site cover		41%
Zoning		Urban Employment
Year constructed/major refurbishment		2009
TENANCY SUMMARY	EXPIRY	AREA (SQM)
Fisher & Paykel	FY25	7,027
VALUATION SUMMARY		
Book value		\$12.7m
Most recent external valuation		\$12.7m
Valuation date		December 2021
Valuer		JLL
Capitalisation rate (last external valuation)		5.25%



15-19 Caribou Drive, Direk

Location

Direk is one of the major northern industrial precincts, benefiting from close proximity to Highway One and the recently completed Northern Connector. The site directly adjoins CIP owned 9-13 Caribou Drive, consolidating a 3.0ha site.

Description

The site offers the flexibility to construct approximately 6,900sqm of modern industrial product as a stand-alone tenancy or extend CIP's adjoining warehouse.







Jesse Curtis

Fund Manager CIP +61 2 8923 8923

Tim Mitchell

Group Head of Investor Relations +61 2 8923 8923

Centuria Industrial REIT | ASX:CIP



centuria.com.au/CIP