

Centuria Industrial REIT | ASX:CIP

Centuria

## Contents

## New South Wales portfolio

10 and 12 Williamson Road, Ingleburn	07
6 Macdonald Road, Ingleburn	08
144 Hartley Road, Smeaton Grange	09
82 Rodeo Drive, Gregory Hills	10
56-88 Lisbon Street, Fairfield	11
37–51 Scrivener Street, Warwick Farm	12
457 Waterloo Road, Chullora	13
92–98 Cosgrove Road, Enfield	14
67-69 Mandoon Road, Girraween	15
74–94 Newton Road, Wetherill Park	16
Wetherill Park Industrial Estate	17
52–74 Quarry Road, Erskine Park*	18
8 Penelope Crescent, Arndell Park	19
29 Penelope Crescent, Arndell Park	20
29 Glendenning Road, Glendenning	21
75 Owen Street, Glendenning	22
8 Lexington Drive, Bella Vista	23
2 Woolworths Way, Warnervale	24

## Victoria portfolio

Telstra Data Centre Complex, Clayton	26
590 Heatherton Road, Clayton South	27
207–219 Browns Road and 500 Princes Highway, Noble Park	28
102–128 Bridge Road, Keysborough	29
324–332 Frankston–Dandenong Road, Dandenong South	30
12-13 and 14-17 Dansu Court, Hallam	31
31-35 Hallam South Road, Hallam	32
95-105 South Gippsland Highway, Dandenong South*	33
43-49 and 51-65 Wharf Road, Port Melbourne	34
870 Lorimer Street, Port Melbourne	35
45 Fulton Drive, Derrimut	36

Fulton Drive Industrial Estate	37
30 Fulton Drive, Derrimut	38
513 Mt Derrimut Road, Derrimut	39
119, 159-169 and 179 Studley Court, Derrimut	40
69 Studley Court, Derrimut*	41
51–73 Lambeck Drive, Tullamarine	42
110 Northcorp Boulevard, Broadmeadows	43
24–32 Stanley Drive, Somerton	44
49 Temple Drive, Thomastown and 2 Keon Parade, Keon Park	45
40 Scanlon Drive, Epping*	46
90-118 Bolinda Road, Campbellfield	47
75–95 and 105 Corio Quay Road, North Geelong	48

### Queensland portfolio

22 Hawkins Crescent, Bundamba	50
1 Ashburn Road, Bundamba*	51
42 Hoepner Road, Bundamba*	52
33–37 and 43–45 Mica Street, Carole Park	53
680 Boundary Road, Richlands	54
616 Boundary Road and 24 West Link Place, Richlands	55
149 Kerry Street, Archerfield	56
51 and 55 Musgrave Road, Cooper Plains	57
5/243 Bradman Street, Acacia Ridge	58
60-80 Southlink Street, Parkinson	59
1 Lahrs Road, Ormeau	60
35 Cambridge Street, Coorparoo	61
69 Rivergate Place, Murarrie	62
46 Gosport Street, Hemmant	63
46 Robinson Road, East Virginia	64
51 Depot Street, Banyo	65
31 Gravel Pit Road, Darra	66
21 Jay Street, Townsville	67

## Australian Capital Territory portfolio

54 Sawmill Circuit,	Hume	69

### Western Australia portfolio

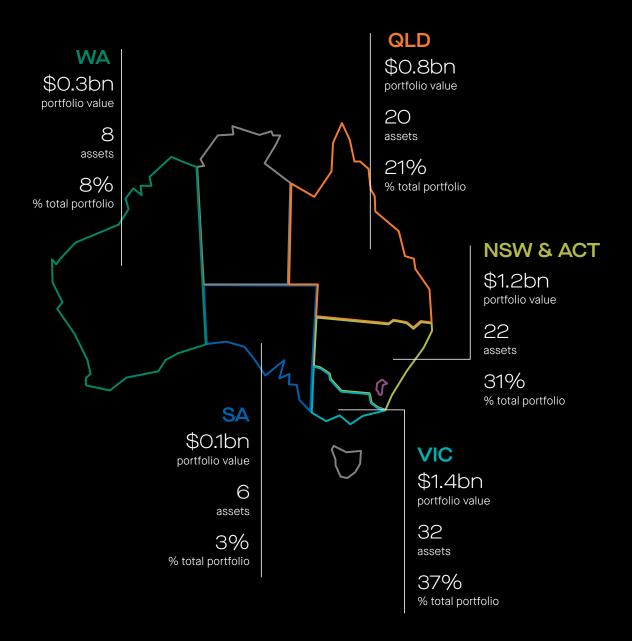
310 Spearwood Avenue and Lot 14 Sudlow Road, Bibra Lake	71
23 Selkis Road, Bibra Lake	72
16–18 Baile Road, Canning Vale	73
204-208 Bannister Road, Canning Vale	74
92 Robinson Avenue, Belmont	75
103 Stirling Crescent and 155 Lakes Road, Hazelmere	76
48-54 Kewdale Road, Welshpool	77

## South Australia portfolio

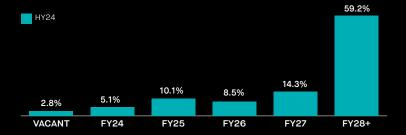
23-41 Galway Avenue, Marleston	79
27-30 Sharp Court, Cavan	80
32-54 Kaurna Avenue, Edinburgh	8′
9–13 Caribou Drive, Direk	82
15-19 Caribou Drive, Direk	83
50-64 Mirage Road, Direk	84



## Overview



## Weighted average lease expiry (by income)



### Key portfolio metrics

METRIC		HY24
Number of assets	#	88
Book value	\$m	3,795
WACR	%	5.64
GLA	sqm	1,325,025
Average asset size	sqm	15,057
Occupancy by income	%	97.2
WALE by income	yrs	7.5
Landholding	ha	303
Freehold ownership	%	99
Located in infill markets	#	83
Number of tenant customers	#	126

## Top 10 tenants (by gross income)

TOP 10 TENANT CUSTOMERS	% TOTAL INCOME	LOCATIONS
Telstra	9%	1
Woolworths	7%	4
Arnott's	7%	2
AWH	4%	2
Visy	4%	2
Fantastic Furniture	2%	1
Green's General Foods	2%	2
API	2%	1
Bidfood Australia	2%	1
Opal ANZ	2%	2



# New South Wales portfolio

- 1 10 Williamson Road, Ingleburn
- 2 12 Williamson Road, Ingleburn
- 3 6 Macdonald Road, Ingleburn
- 4 144 Hartley Road, Smeaton Grange
- 5 82 Rodeo Drive, Gregory Hills
- 6 56-88 Lisbon Street, Fairfield
- 7 37–51 Scrivener Street, Warwick Farm
- 8 457 Waterloo Road, Chullora
- 9 92-98 Cosgrove Road, Enfield
- 10 67-69 Mandoon Road, Girraween
- 11 74-94 Newton Road, Wetherill Park
- 12 160 Newton Road, Wetherill Park
- 13 164 Newton Road, Wetherill Park
- 14 8 Hexham Place, Wetherill Park
- 15 52–74 Quarry Road, Erskine Park
- 16 8 Penelope Crescent, Arndell Park
- 17 29 Penelope Crescent, Arndell Park
- 18 29 Glendenning Road, Glendenning
- 19 75 Owen Street, Glendenning
- 20 8 Lexington Drive, Bella Vista
- 21 2 Woolworths Way, Warnervale





## 10 and 12 Williamson Road, Ingleburn

#### Location

Ingleburn is located approximately  $35 \, \text{km}$  south west of the Sydney CBD and has direct access to the M5 and M7 motorways.


## **Description**

The estate comprises of two manufacturing facilities with associated offices. 10 Williamson Road contains four gantry trains and cross docking facilities and benefits from a large driveway and rear hardstand. 12 Williamson Road offers a substantial distribution and manufacturing facility with internal clearance of around 10 metres.

### **Estate summary**

52,928	9.6	55%	100%
GLA (sqm)	Site area (ha)	Site cover	Occupancy

ASSET SUMMARY	10 WILLIAMSON ROAD	12 WILLIAMSON ROAD
Current book value	\$79.3m	\$69.0m
Capitalisation rate	5.75%	5.25%
Most recent external valuation	December 2023	December 2023
WALE (years)	4.6	12.8
Industrial sub-sector	Manufacturing	Manufacturing
Zoning	IN1 - General Industrial	IN1 - General Industrial
Year constructed/major refurbishment	2007	~1970
TENANCY SUMMARY	AREA (SQM)	
Visy	27,262	
Real Petfood Company	25,666	



## 6 Macdonald Road, Ingleburn

#### Location

Ingleburn is located approximately 35km south west of the Sydney CBD and has direct access to the M5 and M7 motorways.

## **Description**

The property was completed in 2010 and comprises a modern warehouse with associated office space, designed to accommodate two tenancies with basement car parking. The facility includes a container rated hardstand and a truck turning area.

Current book value	\$33.5m
Capitalisation rate	5.50%
Most recent external valuation	June 2023
GLA (sqm)	12,370
Site area (ha)	2.3
WALE (years)	0.8
Occupancy	100%
Industrial sub-sector	Transport Logisitics
Site cover	54%
Zoning	IN1 - General Industrial
Year constructed/major refurbishment	2010
TENANCY SUMMARY	AREA (SQM)
Sekisui House	7,188
Australia Post	5,182



## 144 Hartley Road, Smeaton Grange

#### Location

An established industrial market in southwest Sydney, providing good connectivity to the Hume Highway, M5 and M7 Motorways as well as benefitting from the future Moorebank Intermodal Terminal and Western Sydney Airport developments.

## **Description**

The 1.6ha site comprises a high-quality warehouse and office space. The internal warehouse clearance is between 9.5m and 11.1m complemented by three on-grade roller doors and two loading docks. The property was recently refurbished with an expanded hardstand, new skylights, LED lighting and a refreshed office.

Current book value	\$25.8m
Capitalisation rate	5.50%
Most recent external valuation	December 2023
GLA (sqm)	8,710
Site area (ha)	1.6
WALE (years)	6.3
Occupancy	100%
Industrial sub-sector	Distribution Centre
Site cover	54%
Zoning	IN1 - General Industrial
Year constructed/major refurbishment	2006
TENANCY SUMMARY	AREA (SQM)
Easy Signs	8,710



## 82 Rodeo Drive, Gregory Hills

#### Location

The asset is located in Gregory Hills, within Sydney's south-west, the fastest growing corridor for population in the Sydney metropolitan area, and provides excellent connectivity to the M5 and Camden Valley Way motorways.

## **Description**

The property comprises 742sqm of office and 21,697sqm of 'cross-dock' warehousing, meaning it has loading on opposite sides for receiving and dispatching. The property features drive around access, and ESFR sprinkler system and multiple awnings for all weather loading.

Current book value	\$71.0m
Capitalisation rate	5.25%
Most recent external valuation	June 2023
GLA (sqm)	22,481
Site area (ha)	4.3
WALE (years)	7.0
Occupancy	100%
Industrial sub-sector	Transport Logistics
Site cover	52%
Zoning	IN1 - General Industrial
Year constructed/major refurbishment	2015/2017
TENANCY SUMMARY	AREA (SQM)
GMK Logistics	22,481



## 56-88 Lisbon Street, Fairfield

#### Location

The property is one of the largest and highest quality Super Prime industrial facilities within Sydney's infill markets. The 8.4ha site has three street frontages, provides excellent exposure and is located in close proximity to major arterial roads (Woodville Road and the Hume Highway), the Yennora Intermodal Terminal (2km) and the Parramatta CBD (6km).

### **Description**

The property is one of the largest and highest quality Super Prime industrial facilities within infill markets of Sydney. The asset features minimum clearance of 11.6m, internal and external LED lighting and ESFR sprinklers throughout. The property is accessed via 57 loading docks and the layout of the assets provides potential to be further sub-divided, providing up to four tenancies.

O was the about	Ф000 Б.:
Current book value	\$200.5m
Capitalisation rate	5.50%
Most recent external valuation	December 2023
GLA (sqm)	60,224
Site area (ha)	8.3
WALE (years)	1.8
Occupancy	100%
Industrial sub-sector	Distribution Centre
Site cover	73%
Zoning	IN1 - General Industrial
Year constructed/major refurbishment	2005
TENANCY SUMMARY	AREA (SQM)
Fantastic Furniture	36,636
DB Schenker	23,588



## 37-51 Scrivener Street, Warwick Farm

### Location

Located at Warwick Farm, 31km south west of the Sydney CBD. Warwick Farm is an established industrial precinct located on the northern side of the Hume Highway.

### **Description**

The property comprises a mixture of traditional industrial buildings and modern high clearance warehouses, which have been amalgamated over time.

Current book value	\$70.0m
Capitalisation rate	5.50%
Most recent external valuation	June 2023
GLA (sqm)	28,629
Site area (ha)	4.1
WALE (years)	8.5
Occupancy	100%
Industrial sub-sector	Manufacturing
Site cover	70%
Zoning	IN1 - General Industrial
Year constructed/major refurbishment	~1970
TENANCY SUMMARY	AREA (SQM)
Visy	28,629



## 457 Waterloo Road, Chullora


#### Location

Situated in Chullora, an established industrial precinct, 15km south west of the Sydney CBD and 3km north west of the Enfield Intermodal Logistics Centre. Waterloo Road connects to the Hume Highway, linking the property to Sydney's greater ring-road via close proximity to the M5 and M4 Motorways.

### **Description**

The property comprises freestanding office and warehouse facilities, which were extensively refurbished in 2013. The warehouse benefits from a mix of on-grade and raised dock access, further enhanced via 18 roller doors.

Current book value	\$45.5m
Capitalisation rate	5.50%
Most recent external valuation	December 2023
GLA (sqm)	16,051
Site area (ha)	2.6
WALE (years)	6.8
Occupancy	100%
Industrial sub-sector	Transport Logistics
Site cover	62%
Zoning	IN2 - Light Industrial
Year constructed/major refurbishment	~1980
TENANCY SUMMARY	AREA (SQM)
EWE Global Express	16,051



## 92-98 Cosgrove Road, Enfield

### Location

Enfield is an established industrial and logistics area, c.16km west of the Sydney CBD. The property is adjacent to the Enfield Intermodal Logistics Centre, which is linked to Port Botany.

### **Description**

With three street frontages, the 4.3ha site comprises three warehouses, constructed over various periods, and a large container rated hardstand.

Current book value	\$73.4m
Capitalisation rate	5.50%
Most recent external valuation	June 2023
GLA (sqm)	20,060
Site area (ha)	4.3
WALE (years)	3.0
Occupancy	100%
Industrial sub-sector	Transport Logistics
Site cover	47%
Zoning	IN1 - General Industrial
Year constructed/major refurbishment	1975
TENANCY SUMMARY	AREA (SQM)
K&S Freighters	11,232
Lesandu	8,828



## 67-69 Mandoon Road, Girraween

#### Location

The 4.9ha site is situated in the established and strategic industrial market of Girraween, which is considered a core Western Sydney last mile growth precinct. It offers direct access to key arterials and is within a short drive from residential areas experiencing robust population growth.

## **Description**

The site includes two cold storage warehouses providing ambient, refrigerated and freezer facilities that can operate at -20 degrees Celsius. This appeals to a broad range of cold store users. Warehouse A offers internal clearance up to 10.4m and is accessed via nine raised docks. Warehouse B provides internal clearance up to 11.3m and can be accessed via 13 raise docks.

Current book value	\$84.0m
Capitalisation rate	5.50%
Most recent external valuation	December 2023
GLA (sqm)	25,418
Site area (ha)	4.9
WALE (years)	3.9
Occupancy	100%
Industrial sub-sector	Cold Storage
Site cover	51%
Zoning	IN1 - General Industrial
Year constructed/major refurbishment	~1960/2010
TENANCY SUMMARY	AREA (SQM)
Bidfoods	25,418



## 74-94 Newton Road, Wetherill Park

#### Location

Wetherill Park is located in Sydney's outer central west industrial region with access to the M4, M5 and M7 motorways.

## **Description**

The property is a high capacity logistics facility that includes a 28m high clearance warehouse. The low site cover provides an opportunity to develop a new c.30,000sqm facility.

Current book value	\$39.0m
Capitalisation rate	6.25%
Most recent external valuation	December 2023
GLA (sqm)	16,962
Site area (ha)	5.2
WALE (years)	3.0
Occupancy	100%
Industrial sub-sector	Distribution Centre
Site cover	33%
Zoning	IN1 - General Industrial
Year constructed/major refurbishment	1998
TENANCY SUMMARY	AREA (SQM)
Weir Minerals	15,378



**ASSET SUMMARY** 

## Wetherill Park Industrial Estate

#### Location

The estate is situated on the northern end of Newton Road in the established industrial precinct of Wetherill Park within close proximity to the M7, M4 and M5 junctions and consolidates a 5.3ha land holding.

## **Description**

The estate provide accomodation options ranging from 3,217sqm to 13,233sqm across four buildings. 160 Newton Road is a fully ESFR sprinklered facility offering dual street frontages. 164 Newton Road offers a 5 tonne gantry crane and allows internal clearences of up to 10.5m. All assets are fit for purpose to generate rental income and provides scale for longer term redevelopment potential.

### **Estate summary**

30,399 5.7 53% 100% GLA (sqm) Site area (ha) Site cover Occupancy

100 112111011110	TO THE WORLD	O III MININI I EAGE	III III III III III III III III III II
\$41.1m	\$39.0m	\$15.3m	\$11.5m
5.75%	5.75%	5.75%	5.00%
December 2022	December 2022	December 2023	January 2024
4.8	1.0	4.9	-
Distribution Centre	Distribution Centre	Distribution Centre	Distribution Centre
IN1 - General Industrial	IN1 - General Industrial	IN1 - General Industrial	IN1 - General Industrial
1980	~1990/2000	1994	1980
	AREA (SQM)		
	13,233	•	
	6,392		
	3,217		
	5.75%  December 2022  4.8  Distribution Centre  IN1 - General Industrial	5.75% 5.75%  December 2022 December 2022  4.8 1.0  Distribution Centre Distribution Centre  IN1 - General Industrial IN1 - General Industrial  1980 ~1990/2000  AREA (SQM)  13,233 6,392	5.75%         5.75%         5.75%           December 2022         December 2022         December 2023           4.8         1.0         4.9           Distribution Centre         Distribution Centre         Distribution Centre           IN1 - General Industrial         IN1 - General Industrial         IN1 - General Industrial           1980         ~1990/2000         1994           AREA (SQM)           13,233         6,392

**164 NEWTON ROAD** 

8 HEXHAM PLACE 11 HEXHAM PLACE\*

**160 NEWTON RD** 

## 52-74 Quarry Road, Erskine Park\*


#### Location

Erskine Park is an established industrial suburb, c.45km west of the Sydney CBD, close to the junction of the M4 and M7 motorways.

### Description

The property consists of two modern, drive-through warehouses with associated offices that were completed in late 2014. Warehouse amenity benefits from EFSR rated sprinkler systems. The site includes 74 car spaces.

Current book value	\$19.3m
Capitalisation rate	5.50%
Most recent external valuation	December 2023
GLA (sqm)	4,131
Site area (ha)	1.0
WALE (years)	2.9
Occupancy	100%
Industrial sub-sector	Distribution Centre
Site cover	41%
Zoning	IN1 - General Industrial
Year constructed/major refurbishment	2014
TENANCY SUMMARY	AREA (SQM)
One Stop Warehouse	1,789
Allshelter	2,341



## 8 Penelope Crescent, Arndell Park

### Location

Situated in the M7 Business Hub at Eastern Creek, near the M4 and M7 motorways in Sydney's west.

### **Description**

The property consists of a modern warehouse with 9.5m internal clearance and associated offices refurbished in 2010. A large external undercover storage area of over 950sqm complements surrounding hardstand and parking amenity for 60 cars and 16 trucks.

Current book value	\$32.2m
Capitalisation rate	5.25%
Most recent external valuation	December 2022
GLA (sqm)	11,420
Site area (ha)	2.0
WALE (years)	3.7
Occupancy	100%
Industrial sub-sector	Distribution Centre
Site cover	57%
Zoning	IN1 - General Industrial
Year constructed/major refurbishment	2010
TENANCY SUMMARY	AREA (SQM)
YHI Australia	11,420



## 29 Penelope Crescent, Arndell Park


#### Location

Located 35km west of the Sydney CBD providing excellent connectivity with direct access to the Great Western Highway and M4 motorways and connects to WestConnex, NorthConnex, M7, M2 and M5 motorway arterials providing a large distribution network to the growing population of western Sydney.

### **Description**

The 1.9ha site offers 9,400sqm modern warehouse and office facility. The 8,271sqm warehouse features high-clearance warehousing, six on-grade roller doors, two recess docks, full drive around access, ESFR sprinklers and ample yard circulation space.

Current book value	\$32.0m
Capitalisation rate	5.00%
Most recent external valuation	December 2023
GLA (sqm)	9,419
Site area (ha)	1.9
WALE (years)	2.8
Occupancy	100%
Industrial sub-sector	Distribution Centre
Site cover	50%
Zoning	IN1 - General Industrial
Year constructed/major refurbishment	2006
TENANCY SUMMARY	AREA (SQM)
Jaybro	9,419



## 29 Glendenning Road, Glendenning


### Location

Glendenning is an established industrial precinct in north western Sydney, located at the intersection of the M7 and M2 motorways.

### **Description**

The property consists of warehousing, manufacturing, and head office facilities with large driveway access. The site is utilised as Green's General Food head office and has potential surplus developable land.

Current book value	\$35.2m
Capitalisation rate	5.50%
Most recent external valuation	December 2023
GLA (sqm)	11,516
Site area (ha)	2.6
WALE (years)	4.9
Occupancy	100%
Industrial sub-sector	Manufacturing
Site cover	44%
Zoning	IN1 - General Industrial / SP2 - Infrastructure
Year constructed/major refurbishment	~1975
TENANCY SUMMARY	AREA (SQM)
Green's General Food	11,516



## 75 Owen Street, Glendenning


#### Location

Glendenning is an established industrial precinct located at the intersection of the M7 and M2 motorways.

### **Description**

The property is a modern, industrial warehouse with associated office space constructed in 2009. Container access is provided via four roller shutter doors while the office accommodation is divided over two levels with staff amenity. The site further benefits from three street access points.

Current book value	\$16.6m
Capitalisation rate	5.38%
Most recent external valuation	December 2023
GLA (sqm)	4,670
Site area (ha)	0.8
WALE (years)	2.3
Occupancy	100%
Industrial sub-sector	Distribution Centre
Site cover	58%
Zoning	IN2 - Light Industrial
Year constructed/major refurbishment	2009
TENANCY SUMMARY	AREA (SQM)
Soudal Australia	4,670



## 8 Lexington Drive, Bella Vista

#### Location

The asset is located 40km north of the Sydney CBD in a market with limited warehousing stock benefiting from 'last mile' characteristics, surrounded by business parks and residential. The asset provides excellent connectivity to the M2 and M7 motorways.

### **Description**

The 1.7ha site offers 8,741sqm of modern warehouse and office space. The generic warehouse provides semi-trailer access via two access points and the internal clearance of approximately 12 metres. The superior location and connectivity of the asset suits the operations of Amazon's last mile delivery network.

Current book value	\$18.0m
Capitalisation rate	5.25%
Most recent external valuation	December 2023
GLA (sqm)	4,458
Site area (ha)	0.9
WALE (years)	8.3
Occupancy	100%
Industrial sub-sector	Distribution Centre
Site cover	51%
Zoning	B7 - Business Parks
Year constructed/major refurbishment	2016/2022
TENANCY SUMMARY	AREA (SQM)
Amazon	4,458



## 2 Woolworths Way, Warnervale

#### Location

Located within the Warnervale Business Park. Positioned near the M1 Freeway, 2 Woolworths Way is approximately 65km south of Newcastle and 95km north of Sydney.

### Description

Constructed in 2006 and with low site coverage of 23%, 2 Woolworths Way comprises a high quality, temperature controlled distribution centre. The warehouse includes 9.5m to 13.5m clearances, 47 loading dock levellers and 18 finger docks supporting some 800 daily truck movements. The property benefits from 482 car spaces and hardstand.

Current book value	\$105.0m
Capitalisation rate	6.00%
Most recent external valuation	December 2023
GLA (sqm)	54,196
Site area (ha)	23.2
WALE (years)	7.6
Occupancy	100%
Industrial sub-sector	Distribution Centre
Site cover	23%
Zoning	IN1 - General Industrial
Year constructed/major refurbishment	2006
TENANCY SUMMARY	AREA (SQM)
Woolworths	54,196
· · · · · · · · · · · · · · · · · · ·	· · · · · · · · · · · · · · · · · · ·

## Victoria portfolio

- 1 Telstra Data Centre Complex, Clayton
- 2 590 Heatherton Road, Clayton South
- 3 207-219 Browns Road, Noble Park
- 4 500 Princes Highway, Noble Park
- 5 102–128 Bridge Road, Keysborough
- 6 324–332 Frankston–Dandenong Road, Dandenong South
- 7 12-13 Dansu Court, Hallam
- 8 14-17 Dansu Court, Hallam
- 9 31-35 Hallam South Road, Hallam
- 10 95-105 South Gippsland Highway, Dandenong South
- 11 43-49 Wharf Road, Port Melbourne
- 12 51-65 Wharf Road, Port Melbourne
- 13 870 Lorimer Street, Port Melbourne
- 14 45 Fulton Drive, Derrimut
- 15 140 Fulton Drive, Derrimut
- 16 346 Boundary Road, Derrimut
- 17 85 Fulton Drive, Derrimut
- 18 95 Fulton Drive, Derrimut
- 19 30 Fulton Drive, Derrimut
- 20 513 Mt Derrimut Road, Derrimut
- 21 159-169 Studley Court, Derrimut
- 22 179 Studley Court, Derrimut
- 23 69 Studley Court, Derrimut
- 24 119 Studley Court, Derrimut
- 25 51–73 Lambeck Drive, Tullamarine
- 26 110 Northcorp Boulevard, Broadmeadows
- 27 24-32 Stanley Drive, Somerton
- 28 49 Temple Drive, Thomastown
- 29 2 Keon Parade, Keon Park
- 30 40 Scanlon Drive, Epping
- 31 90-118 Bolinda Road, Campbellfield
- 32 75-95 and 105 Corio Quay Road, North Geelong









## Telstra Data Centre Complex, Clayton

#### Location

Situated in the northwestern end of Clayton, an established industrial pocket in south east Melbourne, approximately 25km from the CBD.

## **Description**

The 3.2ha Telstra Data centre incorporates 10 buildings, including Telstra's new generation 12.7 MW data centre facilities and administrative buildings. The assets operate as a Tier 3 data centre with power feeds from multiple substations and associated power infrastructure. The property has capacity to generate 20.0 MW. The site has potential for future development, providing an opportunity to work with Telstra to explore better use of the surplus land, including the option for a future data centre or commercial development.

Current book value	\$425.0m
Capitalisation rate	4.75%
Most recent external valuation	December 2023
GLA (sqm)	26,934
Site area (ha)	3.2
WALE (years)	26.7
Occupancy	100%
Industrial sub-sector	Data Storage
Site cover	84%
Zoning	Industrial 1
Year constructed/major refurbishment	1980/2013
TENANCY SUMMARY	AREA (SQM)
Telstra	26,934



## 590 Heatherton Road, Clayton South

#### Location

The 1.6ha site is located in the highly desirable infill location of Clayton South which is 27km from the Melbourne CBD. This location provides operators excellent access to major arterial roads including the Princes Highway, Monash Highway and the Eastlink.

## **Description**

The property provides a 9,575sqm of modern warehousing space. The improvements are of a high quality and the fully sprinklered facility offers 9m of internal clearance, ample roller shutter doors, corporate office and truck circulation space.

Current book value	\$27.0m
Capitalisation rate	5.50%
Most recent external valuation	June 2022
GLA (sqm)	9,575
Site area (ha)	1.6
WALE (years)	8.0
Occupancy	100%
Industrial sub-sector	Distribution Centre
Site cover	60%
Zoning	Industrial 1
Year constructed/major refurbishment	2011
TENANCY SUMMARY	AREA (SQM)
Aurora Australis Holdings Pty Ltd	9,575

## 207-219 Browns Road and 500 Princes Highway, Noble Park

#### Location

The estate is located on the south eastern side of Browns Road, c.350m north east of the Princes Highway and 30km south of Melbourne CBD.

### **Description**

Improvements consist of a multi-unit industrial estates offering tenancies ranging from 1,166sqm to 29,426sqm across office and warehouse space. 500 Princes Highway provides internal clearance of up to nine metres and is serviced for dangerous goods.

### **Estate summary**

57,174
GLA (sqm)

10

Site area (ha)

57% Site cover 92% Occupancy

**ASSET SUMMARY 207–219 BROWNS ROAD 500 PRINCES HIGHWAY** Current book value \$75.8m \$34.8m 6.00% Capitalisation rate 6.13% Most recent external valuation December 2023 December 2023 WALE (years) 2.6 **Transport Logistics** Industrial sub-sector Distribution Centre Commercial 2 Commercial 2 Zoning Year constructed/major 1996 1992 refurbishment

TENANCY SUMMARY	AREA (SQM)
E&S Trading Company	29,426
Morrows Freightliners	13,117

29 | Centuria Industrial REIT - Property Compendium HY24 NSW VIC QLD ACT WA SA



## 102-128 Bridge Road, Keysborough

### Location

Approximately 30km south east of the Melbourne CBD, in close proximity to the East Link Freeway.

## **Description**

The property comprises a purpose built industrial cold store facility, and a modern industrial estate of varying building sizes. The site benefits from dual street access.

Current book value	\$50.5m
Capitalisation rate	6.00%
Most recent external valuation	December 2023
GLA (sqm)	24,483
Site area (ha)	4.7
WALE (years)	0.4
Occupancy	77.7%
Industrial sub-sector	Transport Logistics
Site cover	53%
Zoning	Industrial 1
Year constructed/major refurbishment	1975
TENANCY SUMMARY	AREA (SQM)
KLA Logistics	3,587
Cain Equipment	3,176



## 324-332 Frankston-Dandenong Road, Dandenong South

#### Location

Located within a well-established industrial precinct, approximately 39km south east from the Melbourne CBD. The asset is in close proximity to Eastlink, South Gippsland Highway and Greens Road.

### Description

The property consists of three standalone buildings, each with separate road access, offering high clearance, functional warehouses and associated offices.

Current book value	\$59.0m
Capitalisation rate	5.75%
Most recent external valuation	June 2022
GLA (sqm)	28,631
Site area (ha)	5.7
WALE (years)	3.5
Occupancy	100%
Industrial sub-sector	Distribution Centre
Site cover	50%
Zoning	Industrial 1
Year constructed/major refurbishment	1998
TENANCY SUMMARY	AREA (SQM)
Complete Supply Co	28,631

**ASSET SUMMARY** 

Dormakaba

## 12-13 and 14-17 Dansu Court, Hallam

#### Location

Located within an established industrial precinct, some 30km south east of Melbourne CBD. Adjacent to the Princes Highway, the property has good connectivity to the South Gippsland Freeway and M1 Motorway.

#### **Description**

12-13 Dansu Court comprises a modern, semi-detached office of 3,011sqm and a high clearance distribution facility of 8,515sqm, with 8.5m internal clearance, while 14-17 Dansu Court offers high clearance warehouse of 15,333sqm, offices of 1,737sqm.

### **Estate summary**

28,596 GLA (sqm) 6.5 Site area (ha) 44% Site cover 100% Occupancy

7.00=1.001		
Current book value	\$26.8m	\$37.5m
Capitalisation rate	5.50%	5.50%
Most recent external valuation	June 2022	June 2022
WALE (years)	4.8	5.8
Industrial sub-sector	Distribution Centre	Transport Logistics
Zoning	Industrial 1	Industrial 1
Year constructed/ major refurbishment	1992	1992
TENANCY SUMMARY	AREA (SQM)	
Buzz Supplies	17,070	

**12-13 DANSU CT** 

11,526

**14-17 DANSU CT** 

32 | Centuria Industrial REIT - Property Compendium HY24 NSW VIC QLD ACT WA SA



## 31-35 Hallam South Road, Hallam

### Location

The site provides good access to major arterial roads including the Princes Highway, South Gippsland Highway and Monash Freeway.

## **Description**

The asset is an older style manufacturing facility constructed in ~1980 and includes two standalone office/warehouse facilities totalling 4,810sqm on a 1.6ha site, providing CIP repositioning opportunities in the medium term.

Current book value	\$8.0m
Capitalisation rate	6.00%
Most recent external valuation	December 2023
GLA (sqm)	4,810
Site area (ha)	1.3
WALE (years)	2.7
Occupancy	100%
Industrial sub-sector	Transport Logistics
Site cover	37%
Zoning	Industrial 1
Year constructed/major refurbishment	~1980
TENANCY SUMMARY	AREA (SQM)
MaxiTRANS	4,810



# 95-105 South Gippsland Highway, Dandenong South\*

#### Location

Dandenong South is a well-established and tightly held industrial market in Melbourne's south east. The well-connected infill location of the site provides access to four independent freeway interchanges on the Eastlink and South Gippsland Hwy.

### **Description**

The brand new development, known as SouthSide Industrial Estate, comprises six modern industrial units totalling 40,380sqm of lettable area. The asset offers 11.5m internal clearance with 10m cantilevered awnings, ESFR sprinklers and is developed to a Green Building Council of Australia Design & As Built v1.3 5-Star Green Star rating.

Current book value	\$51.7m
Capitalisation rate	5.25%
Most recent external valuation	December 2023
GLA (sqm)	20,265
Site area (ha)	4.1
WALE (years)	4.0
Occupancy	100%
Industrial sub-sector	Distribution Centre
Site cover	50%
Zoning	Commercial 2
Year constructed/major refurbishment	2022
TENANCY SUMMARY	AREA (SQM)
Orora Limited	6,802
SMYBB	5,212



ACCET CHIMANA DV

## 43-49 and 51-65 Wharf Road, Port Melbourne

#### Location

The estate is located in the highly desirable infill location of Port Melbourne, 6km from the Melbourne CBD. The estate provides excellent connectivity with direct access to the Westgate Freeway located just off Todd Road providing links with the Tullamarine Freeway via CityLink and the Monash Freeway.

### **Description**

The facilities across two separate modern warehouses and high quality office accomodation. Both warehouses fully sprinklered facilities internal clearances of up to 10 metres. The generic, rectangular improvements provides numerous access points across the western and southern elevations.

### **Estate summary**

6,788 1.0 69% 70% GLA (sqm) Site area (ha) Site cover Occupancy

ASSET SUMMARY	43-49 WHARF RD	51-65 WHARF RD
Current book value	\$11.5m	\$22.3m
Capitalisation rate	5.00%	5.00%
Most recent external valuation	December 2023	December 2023
WALE (years)	-	9.5
Industrial sub-sector	Distribution Centre	Distribution Centre
Zoning	Commercial 2	Commercial 2
Year constructed/ major refurbishment	2003	2008
TENANCY SUMMARY	AREA (SQM)	
LSH Auto	4,410	

12-10 WHARE DD

E1\_GE WILLADE DD

35 | Centuria Industrial REIT - Property Compendium HY24 NSW VIC QLD ACT WA SA



## 870 Lorimer Street, Port Melbourne

#### Location

The asset provides excellent connectivity with direct access to the Westgate Freeway located just off Todd Road, providing links with the Tullamarine Freeway via CityLink and the Monash Freeway. The property is located in the highly sought after Lorimer precinct on the doorstep of the Melbourne CBD, directly opposite a number of residential towers.

### **Description**

The property consists of a 1,686sqm office over two levels overlooking Lorimer Street and a 754sqm concrete panel warehouse to the rear. There are 52 on-grade car spaces on title.

Current book value	\$15.5m
Capitalisation rate	5.00%
Most recent external valuation	December 2023
GLA (sqm)	2,392
Site area (ha)	0.3
WALE (years)	0.3
Occupancy	100%
Industrial sub-sector	Distribution Centre
Site cover	70%
Zoning	Capital City Zone 4
Year constructed/major refurbishment	c.2005
TENANCY SUMMARY	AREA (SQM)
Wellcom	2,392



## 45 Fulton Drive, Derrimut

#### Location

Approximately c.20km from Melbourne's CBD, within the western industrial precinct, providing good connectivity to the Western Freeway, the Port of Melbourne and CBD.

### **Description**

The high-quality refrigerated distribution centre has freezer facilities that can operate at -25 degrees celsius. The asset also includes cross dock loading and an administration office. It has undeveloped land, providing an opportunity to expand operations to meet future demand.

Current book value	\$62.5m
Capitalisation rate	5.38%
Most recent external valuation	December 2022
GLA (sqm)	10,848
Site area (ha)	3.4
WALE (years)	2.7
Occupancy	100%
Industrial sub-sector	Cold Storage
Site cover	32%
Zoning	Industrial 2
Year constructed/major refurbishment	2010
TENANCY SUMMARY	AREA (SQM)
Woolworths	10,848

### **Fulton Drive Industrial Estate**

#### Location

The estate is located in the established industrial market of Derrimut, west of the Melbourne CBD and provides connectivity to major transport arterials including the Western Freeway and the Western Ring Road.

### **Description**

The 7.0ha estate comprises four separate assets ranging from 3,419sqm to 11,405sqm with excellent manoeuvrability, generous hardstand and truck parking areas. The fit for purpose assets continue to generate rental income and the low site cover and scale provides for longer term redevelopment potential.

#### **Estate summary**

24,043 7.0 34% 100% GLA (sqm) Site area (ha) Site cover Occupancy

85 FULTON DRIVE	95 FULTON DRIVE	140 FULTON DRIVE	346 BOUNDARY ROAD
\$7.4m	\$12.0m	\$26.3m	\$11.9m
6.00%	6.00%	5.50%	6.00%
December 2023	December 2023	June 2022	December 2023
3.6	3.0	4.7	0.7
Distribution Centre	Distribution Centre	Distribution Centre	Transport Logistics
Industrial 2	Industrial 2	Industrial 2	Industrial 2
2002	2000	2003	2000
	\$7.4m 6.00% December 2023 3.6 Distribution Centre Industrial 2	\$7.4m \$12.0m 6.00% 6.00%  December 2023 December 2023  3.6 3.0  Distribution Centre Industrial 2 Industrial 2	\$7.4m         \$12.0m         \$26.3m           6.00%         6.00%         5.50%           December 2023         December 2023         June 2022           3.6         3.0         4.7           Distribution Centre         Distribution Centre         Distribution Centre           Industrial 2         Industrial 2         Industrial 2

TENANCY SUMMARY	AREA (SQM)
Brightlight Nominees	11,405
Fire Rescue Victoria	5,331
MaxiTrans	3,888

38 | Centuria Industrial REIT - Property Compendium HY24 NSW VIC QLD ACT WA SA



# 30 Fulton Drive, Derrimut

#### Location

Derrimut is a well-established industrial market, c.20km west of the Melbourne CBD and provides connectivity to major transport arterials including the Western Freeway and the Western Ring Road.

### **Description**

Constructed in 2001, the Property comprises 10,733sqm of generic warehouse and office accommodation. The warehouse is a combination of dado and full height concrete panel design with access through all elevations. The site provides full drive around access with surplus land on the north west corner.

Current book value	\$21.0m
Capitalisation rate	5.75%
Most recent external valuation	June 2023
GLA (sqm)	10,733
Site area (ha)	2.7
WALE (years)	0.2
Occupancy	100%
Industrial sub-sector	Distribution Centre
Site cover	40%
Zoning	Industrial 2
Year constructed/major refurbishment	2001
TENANCY SUMMARY	AREA (SQM)
Signode Australia	10,733

39 | Centuria Industrial REIT - Property Compendium HY24 NSW VIC QLD ACT WA SA



### 513 Mt Derrimut Road, Derrimut

#### Location

The property is located in the established industrial market of Derrimut, west of the Melbourne CBD and provides connectivity to major transport arterials including the Western Freeway and the Western Ring Road.

#### **Description**

Constructed in 2008 the facility consists of a modern high bay warehouse with full drive around configuration, is fully sprinklered and can be accessed via twelve on-grade roller shutters and two recessed docks. The property also includes circa 8,000sqm of 100 tonne container rated hardstand and canopies.

Current book value	\$27.5m
Capitalisation rate	5.75%
Most recent external valuation	December 2022
GLA (sqm)	12,695
Site area (ha)	2.8
WALE (years)	2.3
Occupancy	100%
Industrial sub-sector	Transport Logistics
Site cover	45%
Zoning	Industrial 2
Year constructed/major refurbishment	2008
TENANCY SUMMARY	AREA (SQM)
Tasman Logistics	12,695



ACCET CUMANAA DV

# 119, 159-169 and 179 Studley Court, Derrimut

#### Location

Derrimut is a well-established industrial market, c.20km west of the Melbourne CBD and provides connectivity to major transport arterials including the Western Freeway and the Western Ring Road. The site is across the road from CIP owned 69 Studley Court.

### **Description**

The estate provides five tenancies ranging from 3,229sqm to 10,105sqm. 159-169 Studley Court was completed in 2019 and offers modern accomodation with a large awning and extensive hardstand areas. 179 Studley Court provides high quality, modern accomodation with generous hardstand and full drive around access and 119 Studley Court comprises 5,419sqm of generic, modern warehouse and office accommodation over two tenancies which was built in 2010.

### **Estate summary**

23,328 5.1 46% 100% GLA (sqm) Site area (ha) Site cover Occupancy

ASSET SUMMARY	179 STUDLEY COURT	159-169 STUDLEY COURT	119 STUDLEY COURT
Current book value	\$20.6m	\$19.0m	\$15.3m
Capitalisation rate	5.75%	5.50%	5.75%
Most recent external valuation	June 2022	June 2022	December 2023
WALE (years)	1.4	2.9	4.7
Industrial sub-sector	Distribution Centre	Distribution Centre	Distribution Centre
Zoning	Industrial 1	Industrial 1	Industrial 1
Year constructed/ major refurbishment	2008	2018/2019	2010
TENANCY SUMMARY		AREA (SQM)	
Volkswagon Australia		10,106	
Polymer Connect		5,497	

150-160 CTUDI EV COUDT

110 CTUDLEY COURT



# 69 Studley Court, Derrimut\*

#### Location

Derrimut is an established industrial precinct, c.20km west of the Melbourne CBD. The property can be accessed via both the Western Ring Road and Westgate Freeway.

#### **Description**

The property is a modern freestanding office and warehouse facility, completed in 2008. It comprises office accommodation positioned over two levels and a high clearance warehouse benefitting from large canopies and large container rated hardstand and truck weighbridge. Access to the warehouse is via 18 roller doors, providing a mixture of on-grade and raised dock access.

Current book value	\$18.5m
Capitalisation rate	5.50%
Most recent external valuation	December 2023
GLA (sqm)	7,183
Site area (ha)	2.2
WALE (years)	1.0
Occupancy	100%
Industrial sub-sector	Transport Logistics
Site cover	33%
Zoning	Industrial 1
Year constructed/major refurbishment	2008
TENANCY SUMMARY	AREA (SQM)
Silk Logistics	7,183



# 51-73 Lambeck Drive, Tullamarine

#### Location

Located within Melbourne Airport's industrial precinct with easy access to major freeways and convenient connectivity to the CBD, Port of Melbourne, established residential and growth corridors, and regional and interstate connections.

### **Description**

This modern industrial facility incorporates a two-level office attached to a high clearance warehouse chamber, complemented by significant loading facilities and canopies.

Current book value	\$21.6m
Capitalisation rate	5.75%
Most recent external valuation	June 2023
GLA (sqm)	9,299
Site area (ha)	1.7
WALE (years)	2.3
Occupancy	100%
Industrial sub-sector	Transport Logistics
Site cover	55%
Zoning	Commercial 2
Year constructed/major refurbishment	~1999
TENANCY SUMMARY	AREA (SQM)
Hellmann Worldwide Logistics	9,299



# 110 Northcorp Boulevard, Broadmeadows

#### Location

Located 15km north of the Melbourne CBD and within a 20-minute drive east of Melbourne Airport. The 3.1ha site, in a tightly held and established industrial precinct, benefits from excellent access to major arterials including the Hume Highway, Western Ring Road and the Metropolitan Ring Road.

### **Description**

The asset offers warehousing for manufacturing & storage and a corporate head office fitted out to a high standard. The property is fully sprinklered, features a 1,985sqm breezeway, has four raised loading docks and multiple on-grade doors. Developed in 2005, the facility underwent a substantial expansion and refurbishment in 2020.

Current book value	\$41.5m
Capitalisation rate	5.25%
Most recent external valuation	December 2022
GLA (sqm)	15,375
Site area (ha)	3.1
WALE (years)	8.9
Occupancy	100%
Industrial sub-sector	Manufacturing
Site cover	50%
Zoning	Commercial 2
Year constructed/major refurbishment	2004/2020
TENANCY SUMMARY	AREA (SQM)
Rollease Acmeda	15,375



# 24-32 Stanley Drive, Somerton

#### Location

Somerton is a recently established industrial area, c.150m west of the Hume Highway intersection and 18km north of the Melbourne CBD.

### **Description**

The property comprises a modern warehouse distribution facility with three substantial high clearance warehouses and associated office accommodation. The property has drive around truck access, including a large amount of undercover high area with cross docking.

Current book value	\$51.1m
Capitalisation rate	5.75%
Most recent external valuation	December 2023
GLA (sqm)	24,350
Site area (ha)	4.4
WALE (years)	0.4
Occupancy	100%
Industrial sub-sector	Manufacturing
Site cover	55%
Zoning	Industrial 1
Year constructed/major refurbishment	2006
TENANCY SUMMARY	AREA (SQM)
Regent RV	14,251
ICS Industries	10,099



# 49 Temple Drive, Thomastown and 2 Keon Parade, Keon Park

#### Location

Thomastown is situated in a well-established industrial location, c.17km north of the Melbourne CBD. The property is on the same Title as CIP's property at 2 Keon Parade, providing an overall landholding of 10.6 hectares.

### **Description**

49 Temple Drive provides modern industrial space and recently refurbished office accommodation. The facility is split across two tenancies and planning is underway for expansion opportunities to expand. 2 Keon Parade was recently extended in 2016 and is currently leased to Opal ANZ. The overall low site cover of the assets provides longer term opportunities to add value through expansion or redevelopment.

#### **Estate summary**

31,919	10.6	30%	100%
GLA (sqm)	Site area (ha)	Site cover	Occupancy

ASSET SUMMARY	49 TEMPLE DRIVE	2 KEON PLACE
Current book value	\$23.3m	\$37.8m
Capitalisation rate	5.75%	5.75%
Most recent external valuation	December 2022	December 2023
WALE (years)	2.9	7.4
Industrial sub-sector	Manufacturing	Manufacturing
Zoning	Industrial 1	Industrial 1
Year constructed/major refurbishment	1990	1990/2016
TENANCY SUMMARY	AREA (SQM)	
Opal ANZ	19,251	
Aidacare	7,198	

# 40 Scanlon Drive, Epping\*

#### Location

Located in the established industrial market of Epping, c.20km north of the Melbourne CBD, within close proximity to the Hume Freeway and Melbourne Wholesale Fruit, Vegetable and Flower Market as well as access to Craigieburn Bypass via Cooper Street interchange.

#### **Description**

The facility comprises a high-clearance modern warehouse constructed in 2007. The asset offers 9,371 sqm of generic warehousing accessed via four on-grade roller doors, is fully sprinklered and provides a large concrete hardstand area.

Current book value	\$10.0m
Capitalisation rate	5.75%
Most recent external valuation	December 2023
GLA (sqm)	4,685
Site area (ha)	0.9
WALE (years)	2.1
Occupancy	100%
Industrial sub-sector	Distribution Centre
Site cover	52%
Zoning	Comprehensive Development Zone - Shedule 2
Year constructed/major refurbishment	2007
TENANCY SUMMARY	AREA (SQM)
Grace Australia	2,033
Gruma	2,653



# 90-118 Bolinda Road, Campbellfield

#### Location

Campbellfield is a well-established and tightly held industrial market in Melbourne's North. The well-connected infill location of the site provides excellent access to the Hume Highway and Western Ring Road providing connectivity in all directions.

#### **Description**

The brand new development, known as M80 Connect, Comprises five modern industrial units totalling 45,422sqm of lettable area. The asset offers 11.5m internal clearance, ESFR sprinklers and sustainability initiatives targeting a Five Star Green Star rating.

	4110.0
Current book value	\$116.0m
Capitalisation rate	5.25%
Most recent external valuation	December 2023
GLA (sqm)	45,422
Site area (ha)	8.7
WALE (years)	3.0
Occupancy	57.8%
Industrial sub-sector	Distribution Centre
Site cover	57%
Zoning	Industrial 1
Year constructed/major refurbishment	2023
TENANCY SUMMARY	AREA (SQM)
ICS Industries	22,014



# 75-95 and 105 Corio Quay Road, North Geelong

#### Location

Located directly opposite the Geelong Port and within 10km of Avalon Airport.

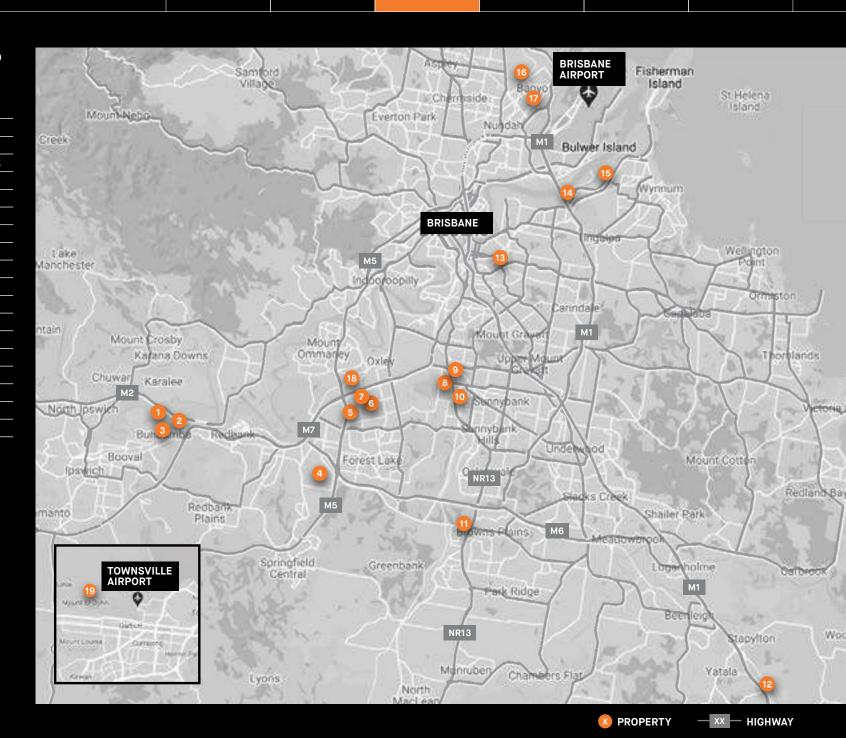
#### Description

The property offers 21,301sqm on a 3.8ha site, consisting of two warehouses and office buildings. The warehouses offer clearance of up to 12.2m and are connected by a fully enclosed transit area. Building 1 offers an enclosed canopy with recessed docks and dock levellers. Building 2 offers on-grade roller shutters and provides transit, drive through loading areas.


Current book value	\$33.5m
Capitalisation rate	6.50%
Most recent external valuation	December 2023
GLA (sqm)	21,302
Site area (ha)	3.8
WALE (years)	7.6
Occupancy	100%
Industrial sub-sector	Distribution Centre
Site cover	56%
Zoning	Industrial 2
Year constructed/major refurbishment	1992/2010
TENANCY SUMMARY	AREA (SQM)
UG Manufacturing Co.	21,302

# Queensland portfolio

- 1 22 Hawkins Crescent, Bundamba
- 2 1 Ashburn Road, Bundamba
- 3 42 Hoepner Road, Bundamba
- 4 33–37 and 43–45 Mica Street, Carole Park
- 5 680 Boundary Road, Richlands
- 6 616 Boundary Road, Richlands
- 7 24 West Link Place, Richlands
- 8 149 Kerry Street, Archerfield
- 9 51 and 55 Musgrave Road, Cooper Plains
- 10 5/243 Bradman Street, Acacia Ridge
- 11 60-80 Southlink Street, Parkinson
- 12 1 Lahrs Road, Ormeau
- 13 35 Cambridge Street, Coorparoo
- 14 69 Rivergate Place, Murarrie
- 15 46 Gosport Street, Hemmant
- 16 46 Robinson Road, East Virginia
- 17 51 Depot Street, Banyo
- 18 31 Gravel Pit Road, Darra
- 19 21 Jay Street, Townsville



50 | Centuria Industrial REIT - Property Compendium HY24 NSW VIC QLD ACT WA SA



# 22 Hawkins Crescent, Bundamba

#### Location

Situated approximately 33km south west of the Brisbane CBD, on the junction of three major highways, offering exceptional access to the Port of Brisbane, the CBD and interstate. The property is in close proximity to CIP's property at 1 Ashburn Road and 42 Hoepner Road, Bundamba.

### **Description**

The building has a 10m internal clearance and is 100% temperature controlled. There is 1,487sqm of office accommodation and 210 car spaces onsite. It was completed in 2009.

710021 001111111111	
Current book value	\$46.0m
Capitalisation rate	6.00%
Most recent external valuation	June 2023
GLA (sqm)	18,956
Site area (ha)	3.8
WALE (years)	1.2
Occupancy	100%
Industrial sub-sector	Distribution Centre
Site cover	50%
Zoning	Low impact business and industry
Year constructed/major refurbishment	2009
TENANCY SUMMARY	AREA (SQM)
API	18,956

# 1 Ashburn Road, Bundamba\*

#### Location

Situated approximately 33km south west of the Brisbane CBD, on the junction of three major highways, offering exceptional access to the Port of Brisbane, the CBD and interstate. The property is in close proximity to CIP's API facility at 22 Hawkins Crescent and 42 Hoepner Road, Bundamba.

### **Description**

The property is The Reject Shop's state distribution facility and comprises a total building area of 26,628sqm. The facility incorporates drive around truck access, 140 car spaces and trailer parking. It was completed in 2010.

710021 00111111111	
Current book value	\$25.8m
Capitalisation rate	6.00%
Most recent external valuation	December 2023
GLA (sqm)	13,314
Site area (ha)	2.6
WALE (years)	1.1
Occupancy	100%
Industrial sub-sector	Distribution Centre
Site cover	52%
Zoning	Regional Business & Industry
Year constructed/major refurbishment	2010
TENANCY SUMMARY	AREA (SQM)
The Reject Shop	13,314



# 42 Hoepner Road, Bundamba\*


#### Location

Located in the Citiswich Business Park, the 2.4ha site has direct access to the Warrego Highway from the north and Brisbane Road from the south. It is strategically positioned near the junction of the Ipswich Motorway and Cunningham Highway. It provides excellent connectivity to Brisbane's major commuter and freight corridors.

### **Description**

The development was completed in June 2021 and provides 10,244sqm of modern office and warehouse accommodation. The project incorporated several sustainability initiatives and is one of Australia's first Five-Star Green Star Design & As Built Certified industrial building under the Green Building Council Australia's new rating guidelines v1.3.

Current book value	\$10.8m
Capitalisation rate	6.00%
Most recent external valuation	December 2023
GLA (sqm)	5,001
Site area (ha)	1.2
WALE (years)	3.3
Occupancy	100%
Industrial sub-sector	Distribution Centre
Site cover	42%
Zoning	Regional Business & Industry
Year constructed/major refurbishment	2021
TENANCY SUMMARY	AREA (SQM)
Jaycar Electronics	2,468
Australia Post	2,533



# 33-37 and 43-45 Mica Street, Carole Park


#### Location

Located in Carole Park, near the junction of the Ipswich and Logan motorways, c.25km south west of the Brisbane CBD. The property adjoins the CIP carpark at 43-45 Mica Street, Carole Park.

### **Description**

The property comprises a food production facility with ancillary office accommodation. The original building was constructed in 1982 with significant expansion works undertaken in 2005.

Current book value	\$41.6m
Capitalisation rate	6.25%
Most recent external valuation	June 2022
GLA (sqm)	18,213
Site area (ha)	2.7
WALE (years)	5.7
Occupancy	100%
Industrial sub-sector	Manufacturing
Site cover	67%
Zoning	RB04L - Regional Business & Industry
Year constructed/major refurbishment	1982/2005
TENANCY SUMMARY	AREA (SQM)
Greens Biscuits	18,213



# 680 Boundary Road, Richlands

#### Location

Located within the well-established Richlands industrial market, 13 kilometres southwest of the Brisbane CBD. Neighbouring occupiers include Target, Coca-Cola and Toll. It is in close proximity to CIP owned 616 Boundary Road and 24 West Link Place, Richlands.

### **Description**

The property is a high-quality logistics facility offering 12,732sqm on a 2.2ha site. The warehouse has a minimum clearance of nine metres and is serviced by a fully reticulated ESFR sprinkler system. Loading is provided by a combination of four recessed docks and an additional 10 roller doors. The property benefits from a drive around configuration capable of servicing B-Doubles.

Current book value	\$31.0m
Capitalisation rate	5.75%
Most recent external valuation	December 2023
GLA (sqm)	12,732
Site area (ha)	2.2
WALE (years)	1.8
Occupancy	100%
Industrial sub-sector	Distribution Centre
Site cover	58%
Zoning	General Industry B
Year constructed/major refurbishment	2008
TENANCY SUMMARY	AREA (SQM)
Independent Liquor Group	12,732



### 616 Boundary Road and 24 West Link Place, **Richlands**

#### Location

The assets are located in the well established industrial market of Richlands, 13km southwest of the Brisbane CBD. The assets are also in close proximity to CIP owned 680 Boundary Road.

### **Description**

616 Boundary Road is a functional industrial facility offering 12,549sqm and is serviced by a fully reticulated ESFR sprinkler system. Loading is provided by a combination of four recessed docks and an additional 10 roller doors. 24 West Link Place offers high quality office and warehouse accomodation with minimum internal clearance of nine metres. Low site cover provides opportunities for redevelopment in the short to medium term.

### **Estate summary**

4.4 17,610 GLA (sqm) Site area (ha)

40% Site cover 100% Occupancy

ASSET SUMMARY	616 BOUNDARY ROAD	24 WEST LINK PLACE
Current book value	\$24.0m	\$12.5m
Capitalisation rate	7.00%	6.50%
Most recent external valuation	December 2023	December 2023
WALE (years)	4.6	4.8
Industrial sub-sector	Transport Logistics	Transport Logistics
Zoning	General Industry B	General Industry A
Year constructed/major refurbishment	1972/2023	2007
TENANCY SUMMARY	AREA (SQM)	
Grays e-commerce Group	12,549	
Suzuki	5.061	



# 149 Kerry Street, Archerfield

#### Location

The Archerfield Industrial precinct is c.13km south of the Brisbane CBD. The precinct is at the junction of Ipswich, Beaudesert and Granard Roads all of which are major southside arterial roads.

#### **Description**

The property is a large manufacturing and storage facility with an attached single-level office building, several demountable buildings, a workshop and large hardstand and truck manoeuvring areas. The main facility was purpose built for Bluescope Steel. It has a low site coverage ratio of 31%, offering flexibility to accommodate current and future tenant requirements.

Current book value	\$38.8m
Capitalisation rate	6.00%
Most recent external valuation	June 2023
GLA (sqm)	13,774
Site area (ha)	4.4
WALE (years)	5.5
Occupancy	100%
Industrial sub-sector	Manufacturing
Site cover	31%
Zoning	General Industry A
Year constructed/major refurbishment	1991
TENANCY SUMMARY	AREA (SQM)
Bluescope Steel	13,774



Region Peak

# 51 and 55 Musgrave Road, Cooper Plains

#### Location

The assets are located in a well established infill industrial market, approximately 11km south of the Brisbane CBD and provides excellent access to the Ipswich Motorway which is approximately 2km to the west of the site. The site is located in close proximity to the Acacia Ridge Rail Terminal providing excellent shipping container logistics from the Port of Brisbane.

### **Description**

The estate offers accomodation options ranging from 642sqm to 5,293sqm across eight tenancies. 55 Musgrave Road offers 10 metre internal clearance and if fully sprinklered with an ESFR system. 51 Musgrave Road include three seperate buildings that provides excellent truck reticulation, extensive hardstand, and ample parking space, The centre building contains gantry crane and rails for two x 5 tonne and one x 2 tonne crane.

#### **Estate summary**

19,504 GLA (sqm)

4.5 Site area (ha) 43% Site cover

83% Occupancy

ASSET SUMMARY	51 MUSGRAVE ROAD	55 MUSGRAVE ROAD
Current book value	\$10.8m	\$22.3m
Capitalisation rate	7.00%	6.50%
Most recent external valuation	March 2023	December 2022
WALE (years)	0.7	1.7
Industrial sub-sector	Transport Logistics	Transport Logistics
Zoning	IN3 - General Industry C	IN3 - General Industry C
Year constructed/major refurbishment	1976/2006	2007/2019
TENANCY SUMMARY	AREA (SQM)	
Mardo Australia	5,116	

3,324



# 5/243 Bradman Street, Acacia Ridge

#### Location

The asset is located in the well-established infill industrial market of Acacia Ridge, approximately 13km south of the Brisbane CBD and provides excellent access to the Ipswich Motorway which is approximately 5km to the west of the site. The site is located in close proximity to the Acacia Ridge Rail Terminal providing excellent shipping container logistics from the Port of Brisbane.

### **Description**

The property is a modern industrial facility with improvement works undertaken in 2019. The asset has been developed to a high standard with high internal clearance and is fully sprinklered with an ESFR system. The low site cover provides excellent truck reticulation, extensive hardstand, undercover awning for all weather loading and ample parking space. The modern two level office component is well presented with staff amenities.

Current book value	\$26.5m
Capitalisation rate	5.50%
Most recent external valuation	June 2022
GLA (sqm)	9,901
Site area (ha)	1.8
WALE (years)	5.8
Occupancy	100%
Industrial sub-sector	Distribution Centre
Site cover	55%
Zoning	General Industry B
Year constructed/major refurbishment	c.1990/2019
TENANCY SUMMARY	AREA (SQM)
Lincon Sentry Group	9,901

59 | Centuria Industrial REIT - Property Compendium HY24 NSW VIC G.L.D ACT WA SA



# 60-80 Southlink Street, Parkinson

#### Location

Part of the Southlink Business Park, 21km south of the Brisbane CBD, providing good connectivity to the western suburbs, Port of Brisbane and Brisbane Airport via the Logan Motorway.

### **Description**

The high-quality refrigerated distribution centre provides a freezer facility that can operate at -25 degrees celsius as well as cross dock loading and an administration office. There is potential for further value-add development to expand operations to meet future demand.

Current book value	\$56.7m
Capitalisation rate	5.50%
Most recent external valuation	June 2023
GLA (sqm)	8,430
Site area (ha)	3.1
WALE (years)	2.9
Occupancy	100%
Industrial sub-sector	Cold Storage
Site cover	27%
Zoning	Low Impact Industry
Year constructed/major refurbishment	2011
TENANCY SUMMARY	AREA (SQM)
Woolworths	8,430



# 1 Lahrs Road, Ormeau

#### Location

The 2.1ha site is strategically located within the Yatala Enterprise Area with direct access to the M1 motorway, equidistant between Brisbane and the Gold Coast.

### **Description**

Built in 2015, the high specification property includes high bay cold storage warehousing with ability to operate the main chamber at -22 degrees celsius and smaller blast chamber at -28 degrees celsius, which appeals to a broad range of cold store users. The internal layout of the main freezer is generic, providing flexibility to be operated as a mix of freezers and chillers.

O was the state of	ΦΕΟ Ο
Current book value	\$52.0m
Capitalisation rate	5.75%
Most recent external valuation	December 2023
GLA (sqm)	9,544
Site area (ha)	2.0
WALE (years)	3.2
Occupancy	100%
Industrial sub-sector	Cold Storage
Site cover	48%
Zoning	Low Impact Industry
Year constructed/major refurbishment	2015
TENANCY SUMMARY	AREA (SQM)
Seabest	9,544

61 | Centuria Industrial REIT - Property Compendium HY24 NSW VIC QLD ACT WA SA



# 35 Cambridge Street, Coorparoo

#### Location

Coorparoo is 3km south of the Brisbane CBD in a key in-fill market, close to rail and major arterials.

#### **Description**

The property comprises a three-level warehouse space and office accommodation with ample power supply and full drive around truck access. The current tenant uses the property for 3D modelling, onsite tooling and manufacturing of louvre window technology. There is potential for value-add development during the medium to long-term, to leverage suitability for last-mile users.

Current book value	\$14.8m
Capitalisation rate	6.25%
Most recent external valuation	December 2023
GLA (sqm)	5,902
Site area (ha)	0.9
WALE (years)	4.5
Occupancy	100%
Industrial sub-sector	Manufacturing
Site cover	63%
Zoning	Low Impact Industrial
Year constructed/major refurbishment	2011
TENANCY SUMMARY	AREA (SQM)
Breezeway	5,902



# 69 Rivergate Place, Murarrie


#### Location

The Australia Trade Coast suburb of Murarrie is c.8km east of the Brisbane CBD. Yamaha Centre is situated on the western side of Rivergate Place, which is readily accessible to the Gateway and Port of Brisbane Motorways.

### **Description**

The property comprises a modern office and warehouse facility, which was constructed in 2008. The site is utilised as Yamaha Motor Australia's head office and nationwide training facility.

Current book value	\$37.5m
Capitalisation rate	6.25%
Most recent external valuation	June 2023
GLA (sqm)	11,353
Site area (ha)	1.5
WALE (years)	4.4
Occupancy	100%
Industrial sub-sector	Distribution Centre
Site cover	75%
Zoning	General Industry C
Year constructed/major refurbishment	2008
TENANCY SUMMARY	AREA (SQM)
Yamaha	11,353



# 46 Gosport Street, Hemmant

#### Location

The asset is highly connected to major infrastructure, in the prime Port of Brisbane precinct, 10km from the Brisbane Airport and c.15km northeast of the Brisbane CBD.

### **Description**

The 12,577sqm building is on a 4.8ha site, providing a low site cover ratio of 26%, with opportunities for future expansion. The warehouse was purpose-built for the storage and distribution of steel related products and as such would suit a variety of uses which require either high bay warehousing, or importantly, overhead gantry crane coverage.

Current book value	\$32.2m
Capitalisation rate	6.50%
Most recent external valuation	December 2023
GLA (sqm)	12,577
Site area (ha)	4.8
WALE (years)	2.3
Occupancy	100%
Industrial sub-sector	Manufacturing
Site cover	26%
Zoning	General Industry C
Year constructed/major refurbishment	2020
TENANCY SUMMARY	AREA (SQM)
Vuly Trampolines	5,465
Australian Steel Company	5,286



### 46 Robinson Road, East Virginia

#### Location

Located in the Northside Industrial market of Virginia in Brisbane's north, which provides excellent connectivity to the Gateway and Southern Cross Motorway as well as close proximity to Brisbane Airport and Port of Brisbane. As a key industrial market in Brisbane, the location has attracted occupiers include Bunnings, Iron Mountain and Linfox.

### **Description**

The high-quality 44,785sqm asset is a modern, purpose-built manufacturing facility with warehouse and office improvements, multi-level car park, driveways and vehicle manoeuvring areas. A strategic asset for Arnott's as it is the only site capable of producing a number of iconic varieties, providing overflow and redundancy for key brands.

Current book value	\$254.5m
Capitalisation rate	5.25%
Most recent external valuation	December 2023
GLA (sqm)	44,785
Site area (ha)	7.2
WALE (years)	26.0
Occupancy	100%
Industrial sub-sector	Manufacturimg
Site cover	62%
Zoning	General Industry C
Year constructed/major refurbishment	1976
TENANCY SUMMARY	AREA (SQM)
Arnott's	44,785

65 | Centuria Industrial REIT - Property Compendium HY24 NSW VIC Q.L.D ACT WA SA



# 51 Depot Street, Banyo

#### Location

The asset is located in Brisbane's Trade industrial region in the established and tightly held industrial suburb of Banyo and provides excellent access to the Pacific Motorway / Southern Way, Sangate and NudgeeRoads. Banyo is popular with industrial occupiers due to its close proximity to the Brisbane CBD (10km), Brisbane Airport (3km) and the Port of Brisbane (8km).

### **Description**

The property was constructed in 2011 and comprises 640sqm of office accommodation and 3,497sqm of cold storage warehousing. The property is fully sprinklered and features on grade roller doors and air locked loading docks.

Current book value	\$21.3m
Capitalisation rate	5.50%
Most recent external valuation	December 2023
GLA (sqm)	4,099
Site area (ha)	0.6
WALE (years)	10.0
Occupancy	100%
Industrial sub-sector	Cold Storage
Site cover	68%
Zoning	Industry (general inustry B)
Year constructed/major refurbishment	2011
TENANCY SUMMARY	AREA (SQM)
Metagenics	4,099



# 31 Gravel Pit Road, Darra

#### Location

The property is located 14km south of the Brisbane CBD in the tightly held Brisbane southside industrial precinct with excellent connectivity to the Centenary Highway and the Ipswich Motorway.

#### **Description**

The 2.2ha site offers a 9,084 sqm distribution centre and a modern corporate office, fully sprinklered high clearance warehousing, ample yard circulation space and secure underground car parking. The location, size and generic nature of the facility is expected to generate leasing interest from a wide range of users.

Current book value	\$19.1m
Capitalisation rate	6.25%
Most recent external valuation	June 2022
GLA (sqm)	8,178
Site area (ha)	2.2
WALE (years)	3.4
Occupancy	100%
Industrial sub-sector	Distribution Centre
Site cover	37%
Zoning	Industry (general industry B)
Year constructed/major refurbishment	2002
TENANCY SUMMARY	AREA (SQM)
Pushy's	8,178



# 21 Jay Street, Townsville

#### Location

The Webb Industrial Estate in Mount St John is approximately 11km west of the Townsville CBD and in close proximity to the Townsville Airport.

### **Description**

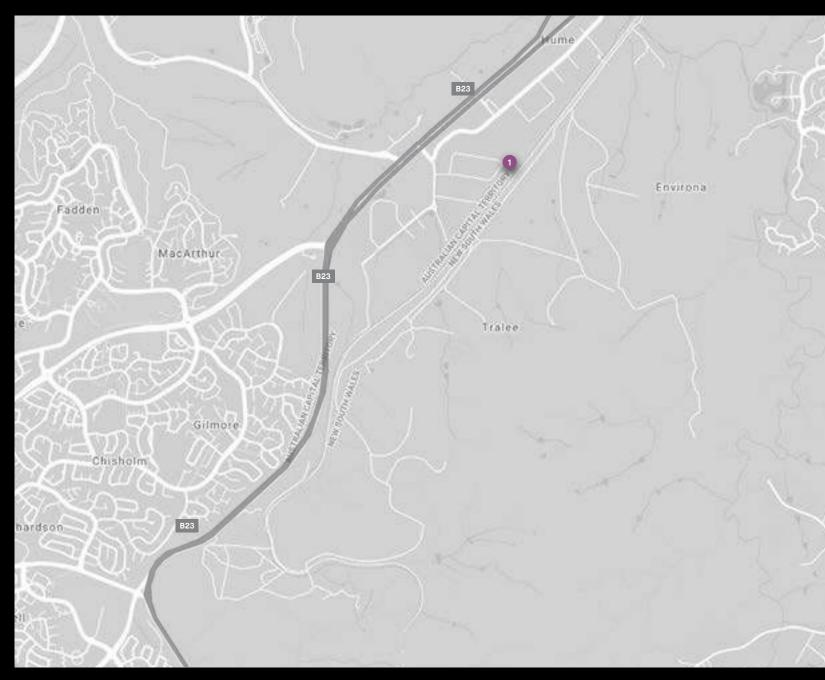
Constructed in 2005, the property consists of a modern freestanding cold storage facility, on a large 2.9 hectare site. The warehouse is accessed via five docks, incorporating rapid rise roller shutter doors and a finger dock. The site also provides single level office accommodation. The property completed a six-month expansion in May 2020, doubling its size and adding cold storage amenities. It is fully leased to sole tenant, Woolworths, until 2032.

Current book value	\$28.2m
Capitalisation rate	7.25%
Most recent external valuation	June 2023
GLA (sqm)	10,291
Site area (ha)	2.9
WALE (years)	8.4
Occupancy	100%
Industrial sub-sector	Distribution Centre
Site cover	35%
Zoning	Medium Impact Industry
Year constructed/major refurbishment	2005/2020
TENANCY SUMMARY	AREA (SQM)
Woolworths	10,291

68 | Centuria Industrial REIT - Property Compendium HY24 NSW VIC QLD ACT WA SA

# Australian Capital Territory portfolio

54 Sawmill Circuit, Hume







# 54 Sawmill Circuit, Hume

#### Location

Located in the industrial precinct of Hume, providing easy access to the Monaro Highway and in close proximity to the Canberra CBD.

### **Description**

Completed in 2010, the property is a warehouse and document storage facility and provides internal clearance of 11m. The property comprises c.8,000sqm of warehouse and 689sqm of office.

Current book value	\$23.2m
Capitalisation rate	5.75%
Most recent external valuation	December 2023
GLA (sqm)	8,689
Site area (ha)	1.8
WALE (years)	3.5
Occupancy	100%
Industrial sub-sector	Transport Logistics
Site cover	48%
Zoning	IZ1 - General Industrial
Year constructed/major refurbishment	2010
TENANCY SUMMARY	AREA (SQM)
Grace Group	8,689

# Western Australia portfolio

- 1 310 Spearwood Avenue, Bibra Lake
- 2 Lot 14 Sudlow Road, Bibra Lake
- 3 23 Selkis Road, Bibra Lake
- 4 16–18 Baile Road, Canning Vale
- 5 204-208 Bannister Road, Canning Vale
- 6 92 Robinson Avenue, Belmont
- 7 103 Stirling Crescent and 155 Lakes Road, Hazelmere
- 8 48-54 Kewdale Road, Welshpool







### 310 Spearwood Avenue and Lot 14 Sudlow Road, Bibra Lake

#### Location

The assets are located within the well established Bibra Lake Industrial precinct, approximately 17km south of the Perth CBD.

### **Description**

310 Spearwood Avenue comprises four warehouses with varying 7.5m and 9.5m internal clearances. The site has drive around and through truck access and three street frontages. Lot 14 Sudlow road comprises a functional 39,485sqm industrial facility leased to Australian Wool Handlers. The low site cover across the assets provides potential future development opportunities.

### **Estate summary**

99,050 21.1 GLA (sqm) Site area (ha) 47% Site cover 95% Occupancy

ASSET SUMMARY	310 SPEARWOOD AVE	LOT 14 SUDLOW ROAD
Current book value	\$73.0m	\$44.0m
Capitalisation rate	7.25%	7.00%
Most recent external valuation	December 2023	June 2022
WALE (years)	2.0	1.6
Industrial sub-sector	Distribution Centre	Distribution Centre
Zoning	Industrial	Industrial
Year constructed/major refurbishment	1990	1970
TENANCY SUMMARY	AREA (SQM)	
AWH Pty Ltd	89,535	

72 | Centuria Industrial REIT - Property Compendium HY24 NSW VIC QLD ACT WA SA



# 23 Selkis Road, Bibra Lake

#### Location


Located within the established Bibra Lake Industrial Area, 17km south of the Perth CBD. The property is in close proximity to the Trust's assets at 310 Speerwood Avenue and Lot 14 Sudlow Road.

### **Description**

The property was constructed in 1993 and further extensions were completed in 2008. The warehouse benefits from a combination of clearances ranging 10m to 12m.

Current book value	\$31.1m
Capitalisation rate	6.50%
Most recent external valuation	June 2022
GLA (sqm)	19,173
Site area (ha)	4.0
WALE (years)	8.5
Occupancy	100%
Industrial sub-sector	Manufacturing
Site cover	48%
Zoning	Industrial
Year constructed/major refurbishment	1993/2008
TENANCY SUMMARY	AREA (SQM)
Opal ANZ	19,173

73 | Centuria Industrial REIT - Property Compendium HY24 NSW VIC QLD ACT WA SA



# 16-18 Baile Road, Canning Vale

#### Location

A prominent location in one of Perth's most established industrial precincts. It is in close proximity to Bannister Road. Canning Vale is regarded as one of Perth's prime industrial locations due to proximity to the CBD, Airport and Fremantle Port.

## **Description**

The property is a 11,048sqm, modern, high-quality office and warehouse facility on a two-hectare site. The warehouse provides full height tilt panel and metal clad elevations with an insulated metal clad roof. The minimum truss height of this facility is 10m.

Current book value	\$26.0m
Capitalisation rate	6.63%
Most recent external valuation	December 2023
GLA (sqm)	11,048
Site area (ha)	2.0
WALE (years)	4.7
Occupancy	100%
Industrial sub-sector	Transport Logistics
Site cover	55%
Zoning	IN1 - General Industrial
Year constructed/major refurbishment	2013
TENANCY SUMMARY	AREA (SQM)
DHL	11,048



# 204-208 Bannister Road, Canning Vale

## Location

A prominent location in one of Perth's most established industrial precincts. Canning Vale is regarded as one of Perth's prime industrial locations due to proximity to the CBD, Airport and Fremantle Port.

## **Description**

The development will deliver approximately 12,300sqm of modern sustainable industrial product with a 5 star Green Star target rating.

Current book value	\$30.7m
Capitalisation rate	6.00%
Most recent external valuation	December 2023
GLA (sqm)	12,300
Site area (ha)	2.5
WALE (years)	1.9
Occupancy	36.5%
Industrial sub-sector	Distribution Centre
Site cover	49%
Zoning	IN1 - General Industrial
Year constructed/major refurbishment	2023
TENANCY SUMMARY	AREA (SQM)
Aerison	3,500



## 92 Robinson Avenue, Belmont

#### Location

An established industrial precinct situated between Perth CBD and Perth Airport, providing good access to arterial routes including the Great Eastern Highway.

## **Description**

Fully occupied by Toll Holdings, the property comprises a fit-for-purpose warehouse and office accommodation. The office component provides flexibility to be configured for the subdivision and accommodation of multiple tenants. The property was developed in 1990 and completely refurbished in 2013 including extension and replacement of the office, amenity areas upgrades, addition of loading canopies and installation of sprinkler systems.

Current book value	\$13.8m
Capitalisation rate	6.75%
Most recent external valuation	December 2023
GLA (sqm)	7,019
Site area (ha)	1.0
WALE (years)	5.5
Occupancy	100%
Industrial sub-sector	Transport Logistics
Site cover	70%
Zoning	Industrial
Year constructed/major refurbishment	1990/2013
TENANCY SUMMARY	AREA (SQM)
Toll Transport	7,019



# 103 Stirling Crescent and 155 Lakes Road, Hazelmere

## Location

Located in close proximity to key infrastructure including the Perth Airport and adjacent to the intersection of the Great Eastern Highway bypass and Roe Highway, providing unique road and train access.

## **Description**

A high-quality Perth metropolitan asset occupying a site area of six hectares across two freehold titles with a low site coverage ratio of 17%.

Current book value	\$31.2m
Capitalisation rate	6.57%
Most recent external valuation	June 2022
GLA (sqm)	9,970
Site area (ha)	6.0
WALE (years)	3.7
Occupancy	100%
Industrial sub-sector	Manufacturing
Site cover	17%
Zoning	Industrial
Year constructed/major refurbishment	2005/2009
TENANCY SUMMARY	AREA (SQM)
Actionblast	6,588
Theiss	3,382



# 48-54 Kewdale Road, Welshpool

#### Location

Welshpool is widely considered to be one of Perth's premier industrial suburbs. The Property occupies a high-profile position with significant frontage (300m) on Kewdale Road and is in close proximity to Perth Airport, Kewdale Intermodal terminal and major arterial roads.

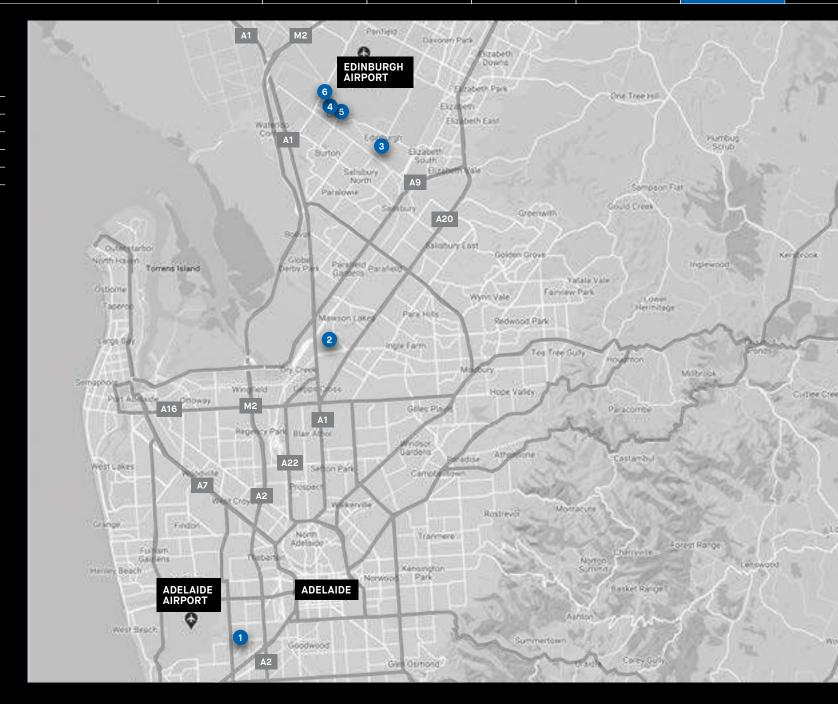
## **Description**

The property comprises 19,004sqm of net lettable area and sits on a high-profile corner site. The property consists of multiple functional buildings and features nine separate tenancies of various sizes, providing a diverse range of income streams from major local, national and multi-national tenant customers.


Current book value	\$40.0m
Capitalisation rate	6.50%
Most recent external valuation	December 2023
GLA (sqm)	19,029
Site area (ha)	3.9
WALE (years)	1.9
Occupancy	100%
Industrial sub-sector	Distribution Centre
Site cover	51%
Zoning	General Industry
Year constructed/major refurbishment	1980/2008
TENANCY SUMMARY	AREA (SQM)
Ames Australia	6,441
Toyota Material Holding	4,977

# South Australia portfolio

- 1 23-41 Galway Avenue, Marleston
- 2 27-30 Sharp Court, Cavan
- 3 32-54 Kaurna Avenue, Edinburgh
- 4 9-13 Caribou Drive, Direk
- 5 15-19 Caribou Drive, Direk
- 6 50-64 Mirage Road, Direk







# 23-41 Galway Avenue, Marleston

## Location

The property is located in the infill market of Marleston, which provides immediate access to the A2 and A6 motorways and Anzac Highway, and is between the Adelaide CBD and the Airport in Adelaide's west.

## **Description**

Occupying a full block with four street frontages, the asset has extensive factory, workshop, administration area, staff canteen, storage and silo housing, and provides unique product line capability for Arnott's.

Current book value	\$40.5m
Capitalisation rate	5.50%
Most recent external valuation	December 2023
GLA (sqm)	23,695
Site area (ha)	4.1
WALE (years)	8.0
Occupancy	100%
Industrial sub-sector	Manufacturing
Site cover	58%
Zoning	Industry
Year constructed/major refurbishment	1992
TENANCY SUMMARY	AREA (SQM)
Arnott's	23,695



# 27-30 Sharp Court, Cavan

#### Location

Located in the well-established infill industrial market of Cavan, approximately 10km North of the Adelaide CBD. The site provides excellent access to Port Wakefield Road which is approximately a kilometre west of the site and provides a direct link to Adelaide CBD and also to Port River Expressway allowing access to shipping logistics at Port Adelaide.

## **Description**

The property is a modern industrial facility built in 2009. The asset has been developed to a high standard with high internal clearance and is fully sprinklered with an ESFR system. The site provides excellent truck reticulation, extensive hardstand, undercover awning for all weather loading and ample parking space.

Current book value	\$20.6m
Capitalisation rate	5.63%
Most recent external valuation	December 2023
GLA (sqm)	8,232
Site area (ha)	2.0
WALE (years)	3.8
Occupancy	100%
Industrial sub-sector	Distribution Centre
Site cover	41%
Zoning	Strategic Employment Zone
Year constructed/major refurbishment	2009
TENANCY SUMMARY	AREA (SQM)
Amazon	4,074
By Design Group	4,158



# 32-54 Kaurna Avenue, Edinburgh

## Location

The industrial precinct of Edinburgh is approximately 21km north of Adelaide, providing accessibility to all major transport corridors including Salisbury Highway, Port Wakefield Road, the Northern Expressway and the new Northern Connector, which is currently under construction. Other major occupiers within the precinct include Coles, Inghams, BAE systems, Ceva Logistics and Carlton & United Breweries.

## **Description**

The high-quality 13,007sqm asset was constructed in 2013 and occupies a 6.5ha site, providing expansive hardstand areas and a low site cover of 20%.

Current book value	\$25.0m
Capitalisation rate	5.75%
Most recent external valuation	June 2023
GLA (sqm)	12,825
Site area (ha)	6.5
WALE (years)	8.0
Occupancy	100%_
Industrial sub-sector	Manufacturing
Site cover	20%
Zoning	Urban Zone Employment
Year constructed/major refurbishment	2013
TENANCY SUMMARY	AREA (SQM)
Mine Tech Engineering	12,825
<u> </u>	<u> </u>



# 9-13 Caribou Drive, Direk

## Location

Located 25km north of Adelaide and 3km from the Northern expressway.

## **Description**

Completed in 2009, the building comprises 7,027sqm of warehouse with 9.65m internal clearance. The property also incorporates 5,900sqm of driveway and hardstand.

Current book value	\$12.8m
Capitalisation rate	6.00%
Most recent external valuation	December 2023
GLA (sqm)	7,027
Site area (ha)	1.7
WALE (years)	1.0
Occupancy	100%
Industrial sub-sector	Distribution Centre
Site cover	41%
Zoning	Urban Employment
Year constructed/major refurbishment	2009
TENANCY SUMMARY	AREA (SQM)
Fisher & Paykel	7,027



# 15-19 Caribou Drive, Direk

## Location

Direk is one of the major northern industrial precincts, benefiting from close proximity to Highway One and the recently completed Northern Connector. The site directly adjoins CIP owned 9-13 Caribou Drive, consolidating a 3.0ha site.

## **Description**

The site offers the flexibility to construct approximately 6,900sqm of modern industrial product as a stand-alone tenancy or extend CIP's adjoining warehouse.



# 50-64 Mirage Road, Direk

#### Location

Direk is one of the major northern industrial precincts, benefiting from close proximity to Highway One and the recently completed Northern Connector. The site is in close proximity to CIP owned 9-13 Caribou Drive and 15-19 Caribou Drive.

## **Description**

The site could be developed into approximately 22,000sqm of brand new super-prime grade industrial product with flexible tenancies ranging from 2,000sqm to the whole site of 22,000sqm to take advantage of strong leasing conditions and appeal to a wide range of tenant customers.



Jesse Curtis
Fund Manager - CIP

Fund Manager - CIP +61 2 8923 8923 Michael Ching

Assistant Fund Manager - CIP +61 2 8923 8923 Tim Mitchell

Group Head of Investor Relations +61 2 8923 8923

